

Earth Sciences Department

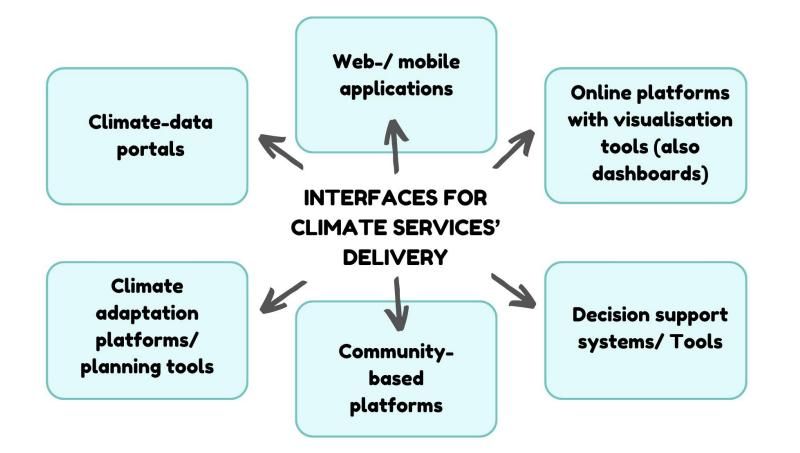


Co-production of knowledge and tools to mainstream climate adaptation

Marta Terrado & colleagues from the Knowledge Integration team, Barcelona Supercomputing Center

FutureMed WG2 Inaugural Meeting on Climate Adaptation

Types of climate knowledge tools/platforms



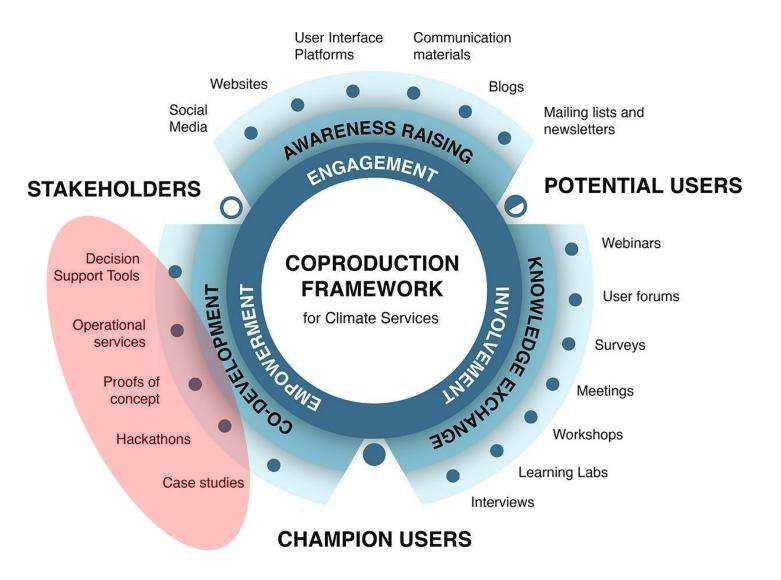


Co-production framework

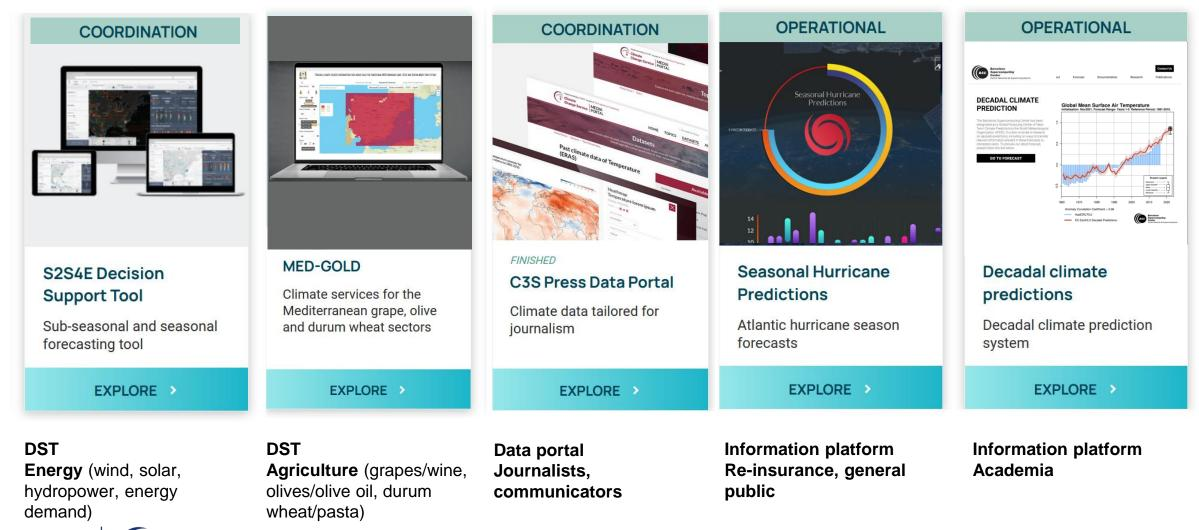
We apply a transdisciplinary knowledge co-production framework that allows feedback loops between users and providers of climate information.

Bojovic et al. (2021) Engagement, involvement and empowerment: Three realms of a coproduction framework for climate services. Global Environ. Change





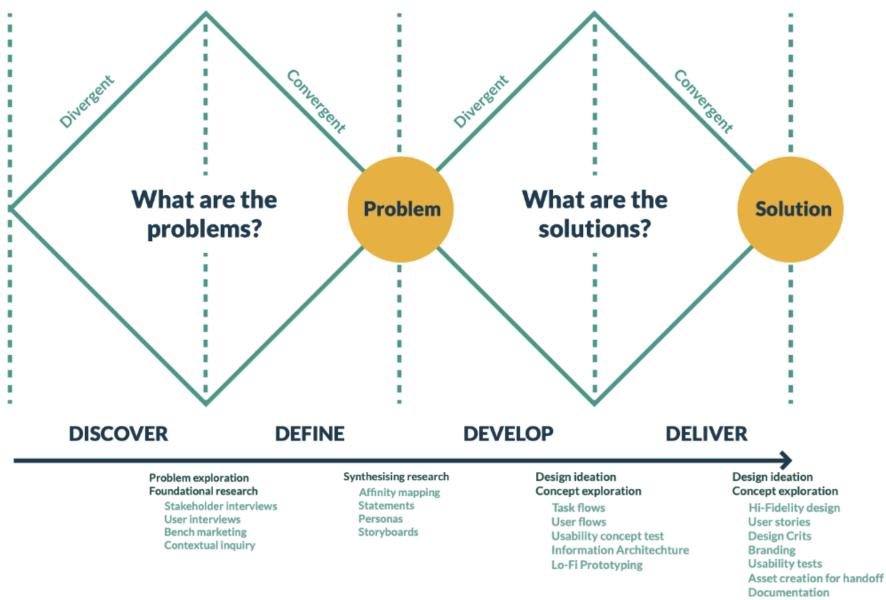
Co-developed climate service platforms



Earth Sciences Department

Barcelona

Human Centered Design

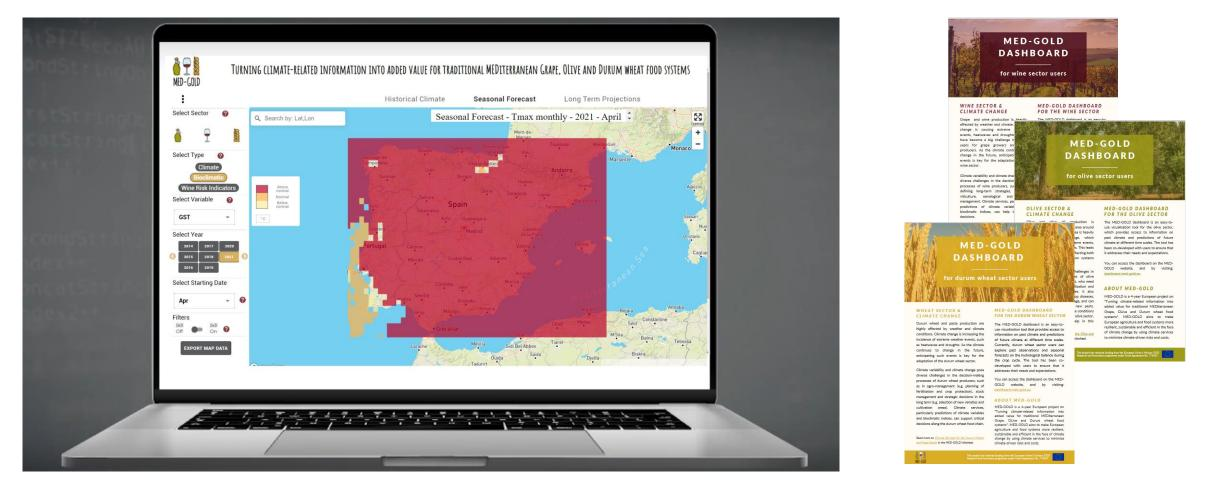


Earth Sciences Department

Documentation Design Quality Assessment (Q



MED-GOLD Dashboard: decision support tool for the agri-food sector in the Mediterranean





BSC Barcelona Supercomputing Center Centro Nacional de Supercomputación *Terrado et al. (2023) Co-production pathway of an end-to-end climate service for improved decision-making in the wine sector. Clim. Serv.*



Spring rain and temperature: increase in the risk of fungal diseases



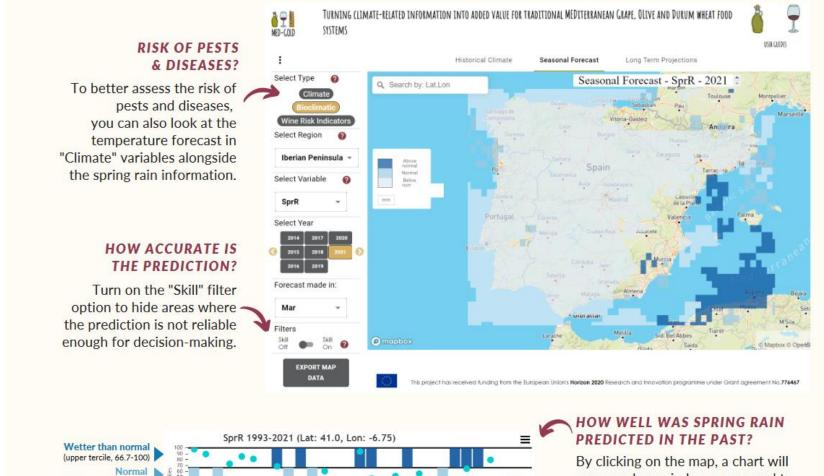
You are a viticulturist. It's March and you need to decide how much stock of plant protection products to buy this season. Rainy and warm springs can favor pest outbreaks in vines.

USE CASE

Is this spring going to be particularly dry or wet?







Tage 400 - 700 + 400 - F00 - 100 - 100 - 900

SprR (All) Observation (All)

By clicking on the map, a chart will appear where circles correspond to values of spring rain observed in past years, and squares show model predictions (*above normal, normal and below normal terciles*).



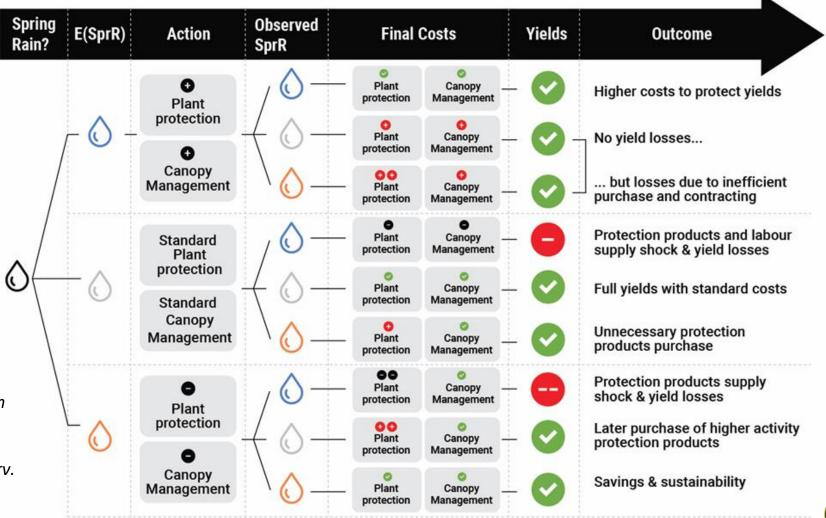




(medium tercile, 33.3-66.7)

Drier than normal (lower tercile, 0-33.3)

Value assessment

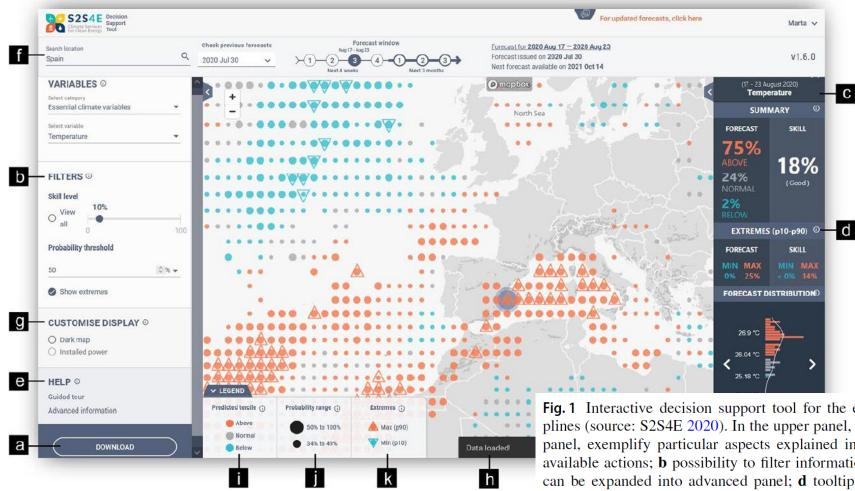


Vigo et al. (2023) Managing Spring rain risks in vineyards: A user-centred approach to identify climate decision triggers in seasonal forecasts. Clim. Serv.

Earth Sciences Department



Developing effective visualisations: lessons from other fields

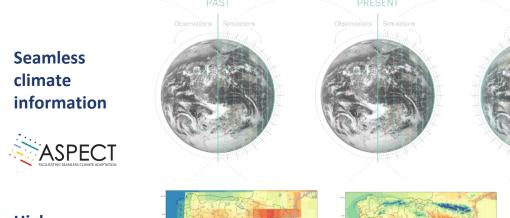


Earth Sciences Department Terrado et al. (2022) Towards more effective visualisations in climate services: good practices and recommendations. Climatic Change.

Fig. 1 Interactive decision support tool for the energy sector that considers aspects from different disciplines (source: S2S4E 2020). In the upper panel, highlighted features that are further expanded in the lower panel, exemplify particular aspects explained in the paper. *User experience aspects*: **a** button reflecting available actions; **b** possibility to filter information for skill, probabilities and extremes; **c** basic panel that can be expanded into advanced panel; **d** tooltips and hyperlinks; **e** help documentation section; **f** search location; **g** customisation options; **h** feedback of system status. *Visualisation design aspects*: **g** use of intuitive patterns and conventions, **i** and **j** glyph map variables' representation (e.g. temperature, precipitation) with circles of changing size and colour and use of contrasting colour hues in a dynamic legend. *Graphic design aspects*: **i** typography with good readability and use of colour blind-friendly palettes. *Psychology aspects*: **k** use of triangle symbols for extremes to enhance attention, **i** simple visual encoding

Towards multi-application tools





Higher resolution for local adaptation

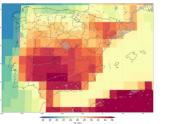
Upscaling of


Guentchev et al.

(2023) Clim. Serv.

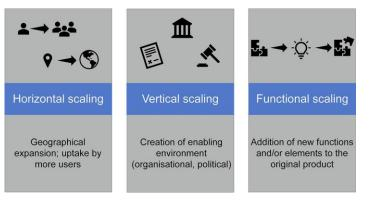
solutions

NGE WEATHER





Daily Tx averaged over JJA for Spain (2020). Source: EC-Earth3, SSP2-4.5 CMIP6 (left); NextGEMS Cycle 2 ICON 5km (ngc2009 / R02B09) (right)



Earth Sciences Department



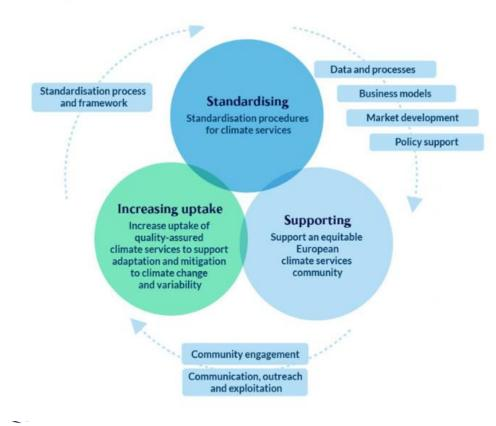
Towards standardisation of climate services

Climateurope2

Earth Sciences

Department

Supporting and standardising climate services in Europe and beyond

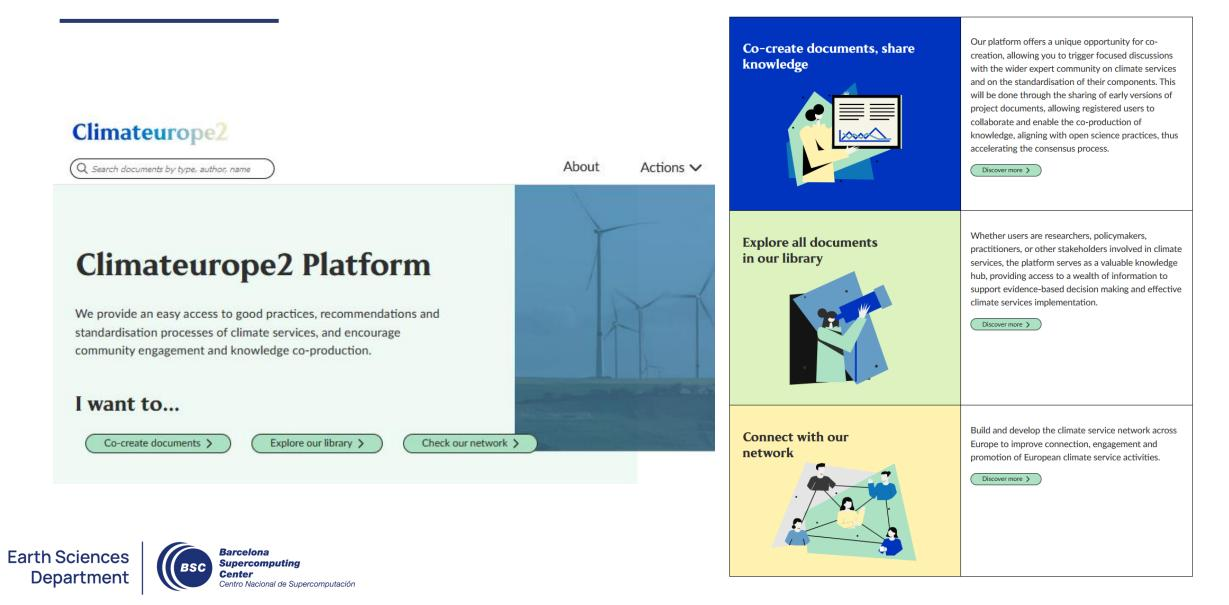


Climateurope2 is a Horizon Europe Coordination and Support Action that will run from 2022-2027. The project aims to support and develop the community of climate services in Europe. It also aims to increase the uptake of climate services and their standardisation process. Climate services are information and knowledge that can help people and organizations deal with the impacts of climate variability and climate change.

JOIN OUR NETWORK

https://climateurope2.eu

Climate services good practices/collaborative platform community-based platform – climate services community





Earth Sciences Department



Thank you!













Contact: marta.terrado@bsc.es