

# **EARTH SYSTEM SERVICES**

**ICTA-BSC** synergies

Albert Soret Miravet and Nicola Cortesi Services - Earth Science Department









# Earth System Services



#### **OUR OBJECTIVE:**

Facilitate technology transfer of state-of-the-art research from local, national to international levels in five areas:

Air quality assessments

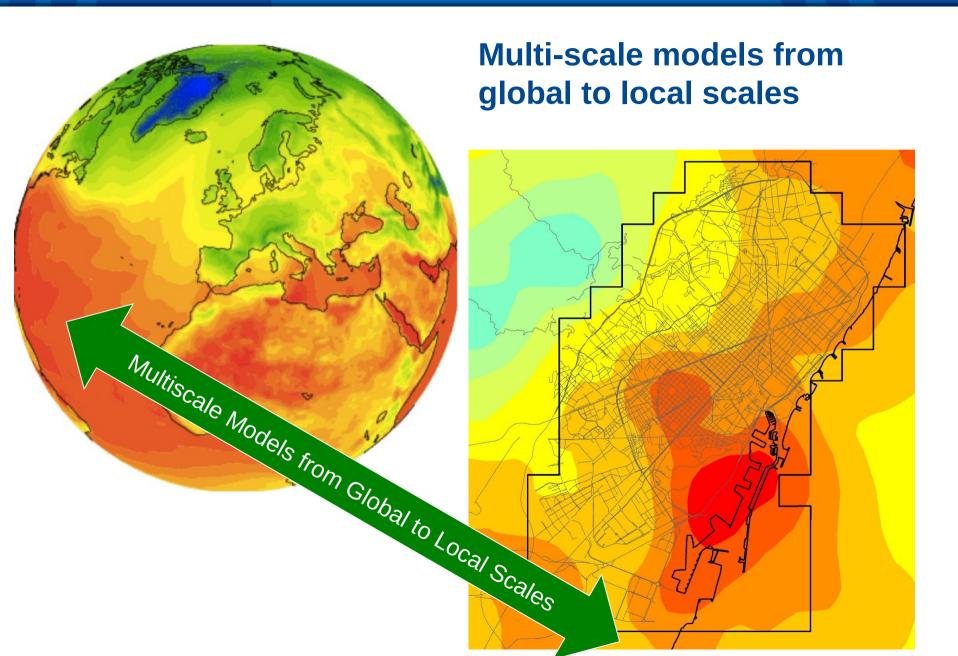
Mineral Dust modelling

Weather forecasting

Climate predictions

**Computational Earth Services** 





# Temporal scales



Air quality

**Mineral Dust** 

Meteorology

Climate predictions

Climate projections

past



Climate predictions

Climate projections

Weeks Nonths Seasons Decades

Century

**DIAGNOSTIC** 

**FORECAST** 

**PREDICTION** 


**PROJECTION** 

# Air Quality Services



#### Air quality forecast system: CALIOPE

Provides air quality related information for the coming days and for the application of short term action plans for air quality managers.



Information is delivered using both online or custom applications:

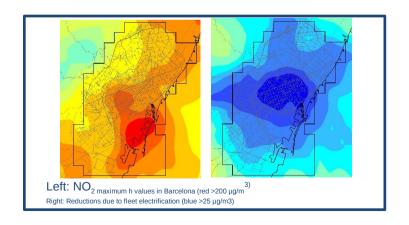




### Air quality impact assessment

Air quality modelling provides comprehensive description of air quality problems by relating emission sources and atmospheric conditions


















#### Mineral Dust Services



Mineral dust forecasts SDS-WAS
North Africa, Middle East and Europe
Regional Center

Early warning system started in 2010





#### **Barcelona Dust Forecast Center**

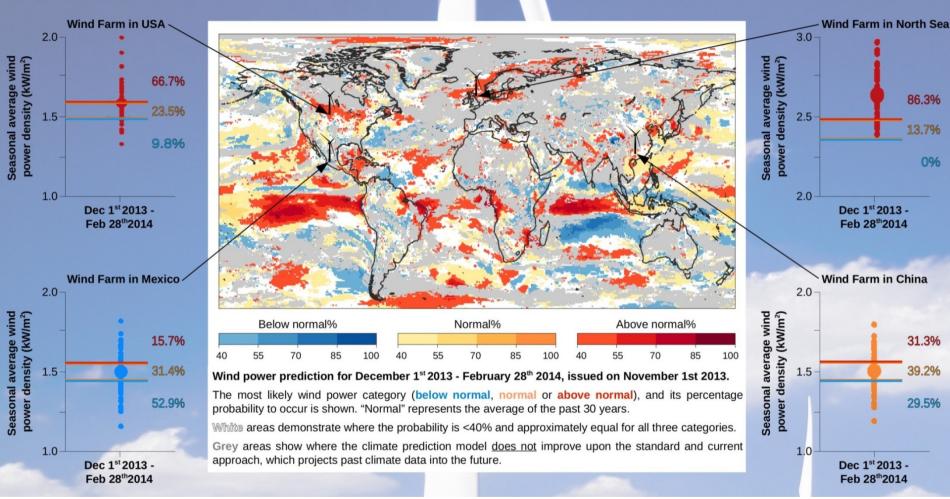
First specialized WMO Center for mineral dust prediction started in 2014







#### Illustrative examples of seasonal wind power predictions



These projects have received funding from:



Seneralitat de Catalunya

Departament de Territori











#### Potential collaboration



• Pollen forecast (Dr. Jordina Belmonte ). FMI example.

• Which models do you use.

CFD, dispersión models?

Are microscale models nested with mesoscale models?

Air pollution has any relation with aerobiological pollution?



An example of a project:
Planting new vineyards for Bodegas Torres



# A case-study: climate projections for wine-makers

Objective: identify if and where grape can grow in Patagonia in 2050





### A case-study: climate projections for wine-makers

#### Wine Indices

Winkler Índex

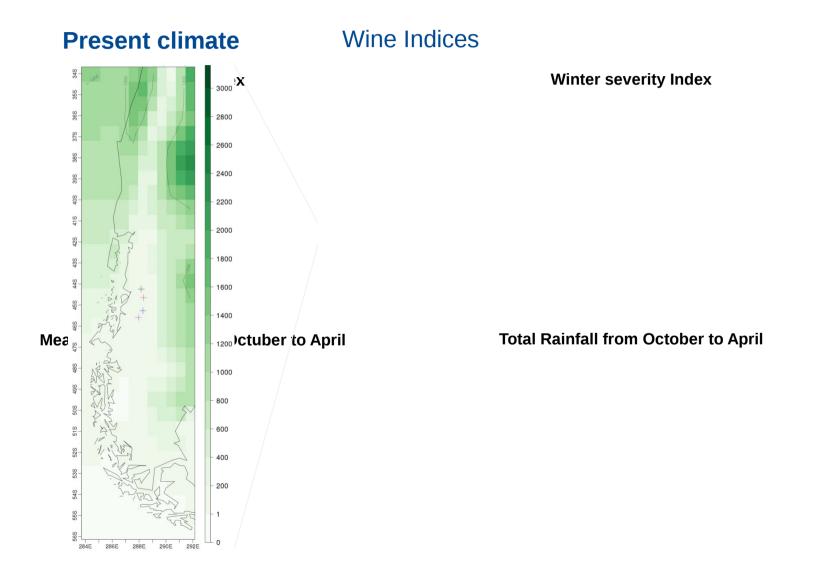
**Winter severity Index** 

**Mean Temperature from October to April** 

**Total Rainfall from October to April** 



# A case-study: climate projections for wine-makers



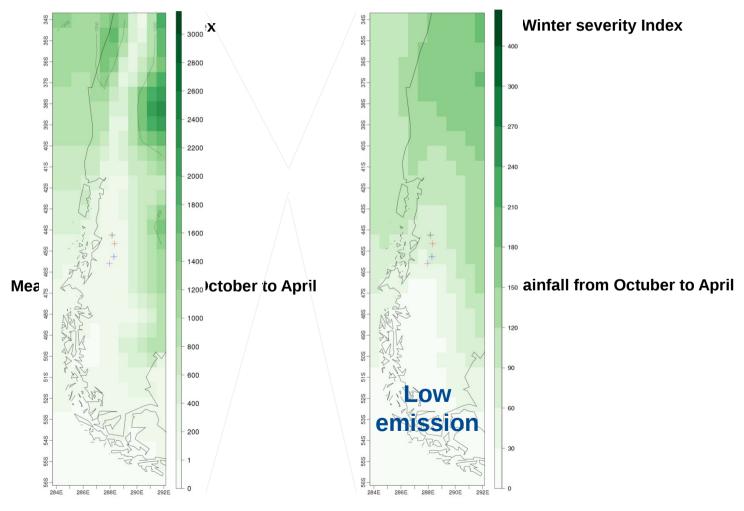


#### A case-study: climate projections for wine-makers

Climate change for two emission scenarios:



Climate change for two emission scenarios: Future Climate (2031-2050) – Present climate



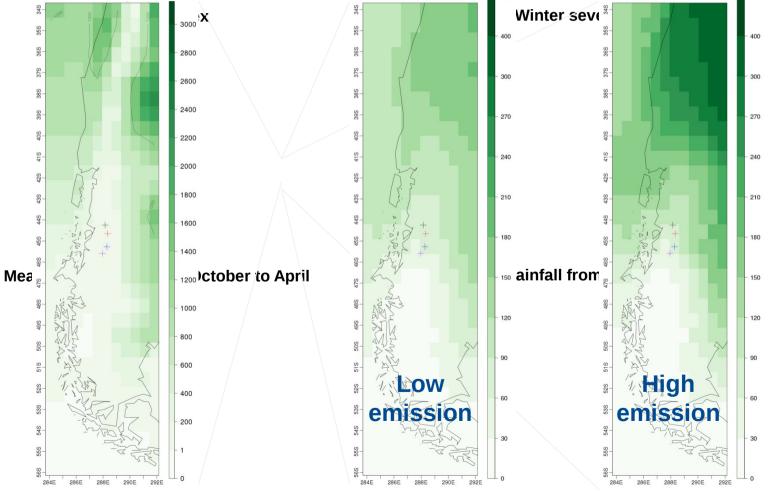


#### A case-study: climate projections for wine-makers

Climate change for two emission scenarios:

Present climate

Future Climate (2031-2050) – Present climate

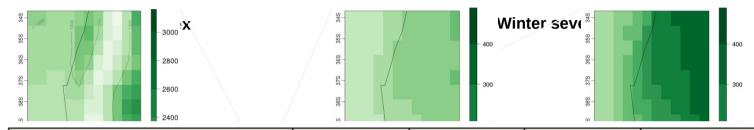




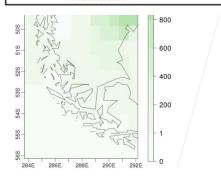
# A case-study: climate projections for wine-makers

#### **Present climate**

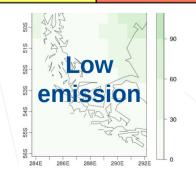
Climate change for two emission scenarios: Future Climate (2031-2050) – Present climate

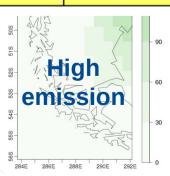


Wine index	Site 1	Site 2	Site 3	Site 4
Mean yearly temperature	1.03°C	1.03°C	1.05°C	1.03°C
Mean temperature oct-apr	1.16°C	1.14°C	1.14°C	1.10°C
Winkler index	75.6°C	77.3°C	59.3°C	44.5°C
Winter severity index	0.85°C	0.86°C	0.96°C	0.97°C
Total yearly rainfall	-114 mm	-109 mm	-85 mm	-96 mm
Total rainfall oct-abr	-95 mm	-93 mm	-71 mm	-79 mm



М







# Thank you!

For further information please contact:
 albert.soret@bsc.es
 nicola.cortesi@bsc.es
 info-services-es@bsc.es