

EARTH SYSTEM SERVICES

Seasonal and Sub-seasonal climate predictions

Francisco Doblas-Reyes

Earth Science Department Director









Earth Sciences Department



Merging process between





New structure: 4 groups (~ 50 people)

COMPUTATIONAL EARTH SCIENCES

ATMOSPHERIC COMPOSITION

CLIMATE PREDICTIONS

EARTH SYSTEM SERVICES

Earth System Services



OUR OBJECTIVE:

Facilitate technology transfer of state-of-the-art research from local, national to international levels in five areas:

Air quality assessments

Mineral Dust modelling



Weather forecasting

Climate predictions



Computational Earth Services

Temporal scales



past



Weeks Months Seasons Decades

Century

DIAGNOSTIC

FORECAST

PREDICTION

PROJECTION









Mineral Dust Services for solar energy





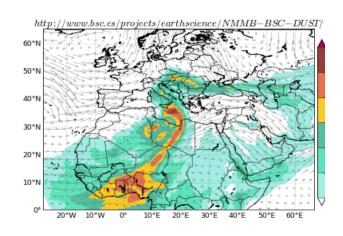
1. Mineral dust assessment

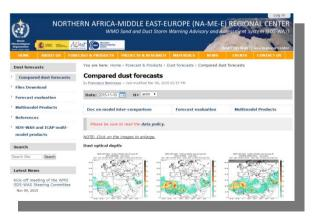
BSC has developed in collaboration with NCEP the NMMB/BSC-Dust model.

- REGIONAL AND GLOBAL SCALES
- ON-LINE FEEDBACKS: DUST-RADIATION INTERACTION

2. Forecast system

Provides early-warning information about current and future dust concentration and derived parameters critical for specific sectors.







Climate services for wind energy



ESS partnership in EU Projects in climate services for the energy sector



SPECS: Seasonal-to-decadal climate Prediction for the improvement of European Climate Services

EUPORIAS: EUropean Provision Of Regional Impact Assessment on a Seasonal-to-decadal timescale

NEWA: New European Wind Atlas

PRIMAVERA: Process-based climate simulation: advances in high-resolution modelling and european climate risk assessment

IMPREX: Improving predictions and management of hydrological Extremes

CLIM4ENERGY: Climate for Energy


e.g. Seasonal wind speed predictions

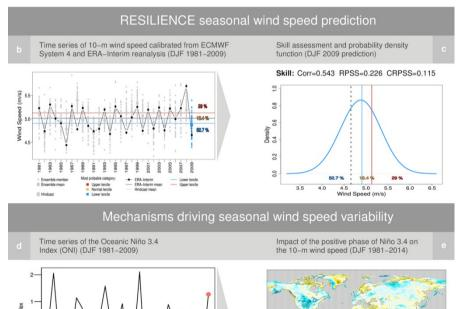


-0.6 -0.4 -0.2 0



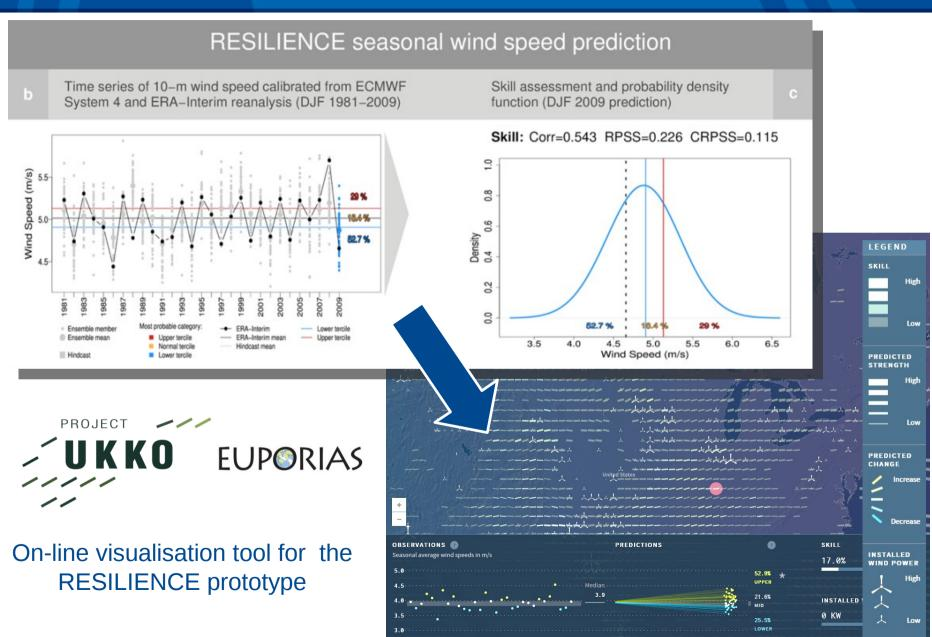
- Data from **ECMWF** (European Centre for Medium-Range Weather Forecasts)
- We assess the global behaviour providing probabilistic predictions
- Aggregated output in terciles:
 - Above normal
 - Normal
 - Below normal



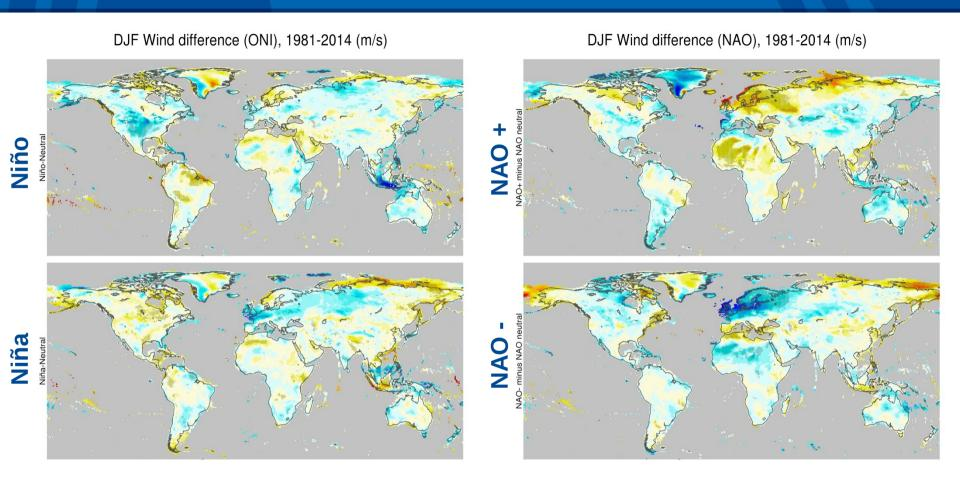


e.g. Seasonal wind speed predictions





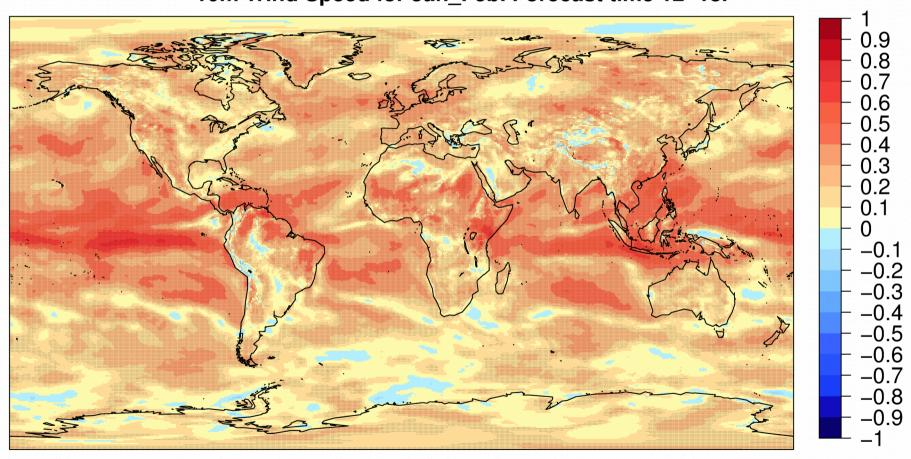
e.g. Climate drivers of seasonal variability (BSC Supercomputing Supercomputation Center Centro Nacional de Supercomputación



Skill map for sub-seasonal

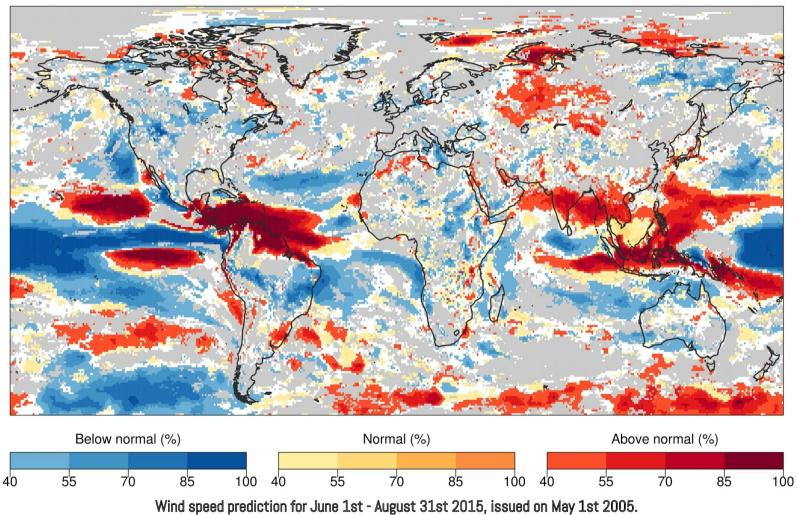


Correlation of ECMWF Monthly Prediction System 10m Wind Speed for Jan_Feb. Forecast time 12–18.



Summer 2015 prediction with verification (





The most likely wind power category (below normal, normal or above normal), and its percentage probability to occur is shown. "Normal" represents the average of the past. White areas show where the probability is <40% and approximately equal for all three categories. Grey areas show where the climate prediction model does not improve upon the standard and current approach, which projects past climate data into the future.

Climate predictions for wind power



Pre-Construction Decisions: Annual to Decadal Timescales

Wind farm planners: Site selection

Wind farm investors: Evaluate return on investments

Policy makers: Understand changes to energy mix

Post-Construction Decisions: Monthly to Seasonal Timescales

Energy producers: Resource management strategies

• **Energy traders:** Resource effects on markets

• Wind farm operators: Planning for maintenance works

• Wind farm investors: Optimize return on investments



Thank you!

For further information please contact info-services-es@bsc.es