

Part A - Project summary

A.1 Project Identifica	tion										
Acronym	AIRe NET										
Title		ucing Emissions with a Networking Enrollment of Towns. Networking multi-level approach for medium size urban authorities with local stakeholders breaks boundaries coordinated actions to enhance air quality.									
Project Number	UIA03-074										
(Main) Urban Authority	Granollers city council	ollers city council - GR									
ERDFrate	80.00%										
Project Duration	Start Date	01/11/2018									
	End Date	31/10/2021									
	Total Months	36									
Торіс	Air quality										
A.2 Project summary											
Description	Air pollution is not alwa Scattered estimates o relevant information for Isolated cities' actions The direct and indirect Citizens and economi "Together is better". Th understand the scope The innovation is the t	pundaries. Understanding the territorial scope, the causes and solutions need coordinated efforts at many levels. ays visible and it is difficult to agree solutions when the analysis is done city by city. In emissions from traffic flows, industrial and agricultural burning of vegetable waste inventories are updated separately multiplying the cost to get them and lacking om neighbor cities. Use resources inefficiently: mobility plans, separated mechanisms to face pollution episodes, or different modeling methods among cities. teffects a local policy go beyond that urban authority territory. c activities implication asks for clear facts and evidence on the need and direct effects of their actions in the air they breathe. he project will develop means to favor cooperation in a multi-level governance approach that goes beyond the urban authorities borders, and shares information to of the problem and the coordinated local solutions that are effective according to source contribution. soutom up coordination sought by a continuous urban area made of seventeem medium size cities who need to add up capacities and resources to start new s with regional authorities, nearby metropolis, industry, economic sectors, research centers and citizens.									

1/122



Partner		ERDF co-fir	nancing		Contribution		То	tal
Partner	Country	EUR	ERDFrate	Public	Private	Total	Budget	%of project budget
PP 1 - Granollers city council - GR	ES	434,094.48	80.00%	108,523.62	0.00	108,523.62	542,618.10	11.04%
PP 2 - Mollet del Vallès City Council - MOLL	s ES	329,536.04	80.00%	82,384.01	0.00	82,384.01	411,920.05	8.38%
PP 3 - Montornes del Valles town council - MON	ES	159,140.80	80.00%	39,785.20	0.00	39,785.20	198,926.00	4.05%
PP 4 - Barcelona Provincial Council - DIBA	s ES	416,999.64	80.00%	104,249.91	0.00	104,249.91	521,249.55	10.60%
PP 5 - THIGIS SERVEIS AMBIENTALS, S.L TH	s ES	267,094.08	80.00%	0.00	66,773.52	66,773.52	333,867.60	6.79%
PP 6 - Barcelona Supercomputing Center - BSC	s ES	358,919.04	80.00%	89,729.76	0.00	89,729.76	448,648.80	9.13%
PP 7 - CSIC (Spanish National Research Council)	s ES	429,117.80	80.00%	107,279.45	0.00	107,279.45	536,397.25	10.91%
PP 8 - Government of Catalonia	s ES	744,778.04	80.00%	186,194.51	0.00	186,194.51	930,972.55	18.94%
PP 9 - BUSUP TECHNOLOGIES SL	s ES	140,741.52	80.00%	0.00	35,185.38	35,185.38	175,926.90	3.58%
PP 10 - CTRL4 ENVIRO, S.L CTRL4	s ES	203,283.04	80.00%	0.00	50,820.76	50,820.76	254,103.80	5.17%
PP 11 - UNIVERSITAT POLITECNICA DE CATALUNYA - InLUPC	s ES	449,127.00	80.00%	112,281.75	0.00	112,281.75	561,408.75	11.42%
Total (€)		3,932,831.48	80.00%	830,428.21	152,779.66	983,207.87	4,916,039.35	100.00%



Part B - Partnership

Relevance of the Partnership

Since 2016, Air Quality (AQ) issues have been discussed in the Supra-Municipal Group, led by (GR), with neighbor cites, the scientific community and the regional government. GR and MOLL, both DEGURBA1, have automatic stations on AQ. The rest of SMG's cities are part of the wider group coordinated by DIBA and DTES of Generalitat of Catalonia which guarantee vertical governance integration, developing systems to share emission registers, model estimates and communication. The bottom up participation (citzens, economic activities) will be boosted by TH, which will coordinate day to day MRe NET and is in charge to prompt the Air Pollution Abatement Marathon, and, by BUP who will define opportunities for collective transport. AQ modeling activities will be led by BSC with traffic simulations by InLUPC complemented with traffic flows analysis with cameras by CTRL4. The last; one local innovative business will research on image indicators to complement the tasks of AQ monitoring by CSIC.

B.1 - (Main) Urban Authority

Organisation name (Origin	nal)	Ajuntam	Ajuntament de Granollers							
Organisation name (Englis	sh)	Granolle	ers city council - G	R						
Member state		SPAN								
Number of inhabitants			59,954							
Comments, if necessary										
Department(s)/unit(s)/divis	sion(s) concerned	Superior Chief ser Engineer	r technical environ ervice environment ering services and	nt will be the leader, accomp ment - Marta Chillida t - Quim Comas public roads - Mquel Pujac - Josep Lluis Castell	-	ervices Services, Ma	aintenance	and Construc	tions. Pe	ople involved:
Address	Street	Pl. Porxa	ada 6		Contac	t Person	Position		Technic	ian of environmental department
	Post Code	08401					Title		Ms	
	Town	Granolle	rs				Forename	•	Marta	
	NUTS 2	Cataluña	а				Surname		Chillida	Munguet
	NUTS 3	Barcelor	na				Email Add	lress	mchillid	a@ajuntament.granollers.cat
							Phone Nu	mber	+34	938 603 206
Legal representative	Position	Major								
	Title	Mr								
	Forename	Josep								
	Surname	Mayoral	Antigas							
	Email Address	alcaldia	@ajuntament.gra	nollers.cat						
	Phone Number	+34	938 426 603							
Legal status of the organis	sation	Public				Partner type		Local public	authority	
VAT number		P080950	JOB							
VAT recoverable		No								
Involvement in the design	phase	Comarca	al, and DIBA to fin il collectives and i	d the best way to coordinate	e actions with the	rest of the municipa	alities in the	wider group	of stakeh	n, had meetings a part with Consell lolders. GR had different meetings with achinicians in charge of SmartCAT in
Involvement in the implem	entation phase	policies, and TH.	, industrial emissi	ions, traffic and agriculture in nsible as well, with the asso	n the region) have	e made necessary to	o design a	distinct project	ct manag	ance (DTES has competence in AQ ement with the cooperation of two PP: DIBA d the implementation of those actions and
Competences and experie the challenge addressed?		problem	leaft out importar		boundaries. The	seventeen SMG mu	unicipalities	in ARe NET		GR (2011) but the dimension of the 16), with the leadership of GR, set actions
Experience in participating EU co-financed projects of projects.		2017 ALI 2016 CC 2016 TH	OMPOSE Interreg I IERMOS RIA Rese	g SUDOE. ora del riu Congost. Life +. I Mediterranean 1MED15_2.2. earch and Innovation action Euroregió Pirineus – Medite	2_M23_209 723636	00768 - LIFE ALNUS	6			



Total Partner Budget

PROGRAMME CO-FINANCING			Total (€)		
ERDF(€)	ERDF Co-financing rate (%)	Public Contribution (€)	Private Contribution (€)	Total Contribution (€)	Total ⊟igible Cost (€)
(a)		(b)	(c)	(d)=(b)+(c)	(e)=(a)+(d)
434,094.48	80.00%	108,523.62	0.00	108,523.62	542,618.10

Work Package	Staff Costs (€)	Office and administration (€)	Travel and accommodation (€)	External expertise and services (€)	Equipment (€)	Infrastructure and Works (€)	Sub-total (€)	Revenues (€)	Total (€)
WP 1	0.00	0.00	0.00	20,000.00	0.00	0.00	0.00	0.00	20,000.00
WP 2	32,000.00	4,800.00	6,500.00	0.00	0.00	0.00	43,300.00	0.00	43,300.00
WP 3	2,000.00	300.00	0.00	14,000.00	0.00	0.00	16,300.00	0.00	16,300.00
WP 4	6,000.00	900.00	0.00	35,000.00	0.00	0.00	41,900.00	0.00	41,900.00
WP 5	28,340.00	4,251.00	0.00	36,000.00	0.00	0.00	68,591.00	0.00	68,591.00
WP 6	52,000.00	7,800.00	0.00	15,100.00	0.00	0.00	74,900.00	0.00	74,900.00
WP 7	26,054.00	3,908.10	0.00	15,200.00	0.00	0.00	45,162.10	0.00	45,162.10
WP 8	12,000.00	1,800.00	0.00	15,000.00	48,665.00	140,000.00	217,465.00	0.00	217,465.00
WP 9	0.00	0.00	0.00	15,000.00	0.00	0.00	0.00	0.00	15,000.00
Total (€)	158,394.00	23,759.10	6,500.00	165,300.00	48,665.00	140,000.00	542,618.10	0.00	542,618.10
%of total budget	29.19%	4.38%	1.20%	30.46%	8.97%	25.80%	100.00%	0.00%	100.00%



B.2 - Associated	Urban	Authority	(Partner 2)

Organisation name (Origi	nal)	Ajuntar	nent de Mollet del Vallès						
Organisation name (Engli	sh)	Mollet	del Vallès City Council - MOLL						
Member state		SPAN							
Number of inhabitants			52,242						
Comments, if necessary									
Department(s)/unit(s)/divi	sion(s) concerned	PUPAN	IA: Urban landscape and Environment.						
Address	Street	Plaça Major 1		Co	Contact Person Position			Environ	imental technician
	Post Code	08100				Title		Ms	
	Town	Mollet	del Vallès			Forename		Maria	
NUTS 2		Catalui	ña			Surname		Busque	ets
	NUTS 3	Barcelo	ona			Email Add	lress	mabus	quets@molletvalles.cat
						Phone Nu	mber	+34	935 719 500
Legal representative Position		Mayor							
Title		Mr							
Forename		Jose							
	Surname	Monras							
	Email Address	epallar	res@molletvalles.cat]					
	Phone Number	+34	935 719 500						
Legal status of the organi	isation	Public			Partner type		Local public	authority	/
VAT number		ESP08	12300B						
VAT recoverable		No							
Involvement in the design	phase	Gathering with several urban authorities of the shire of Vallès Oriental and some companies involved in air quality control and possible partners. Attended weekly meetings with cities partners and companies partners Phone calls and skype with cities partners and companies partners Mail conversations with cities partners and company's partners.							
Involvement in the implem	nentation phase	Mollet del Vallès participates as an Associated Urban Authority. Our technicians and experience in air quality management, will help to achieve the goals of the project. We are involved in all the work packages, some of them in more participation than the other ones. The main work packages we are involved are: Work package 5: Definition, design and monitoring of local and regional strategies: mobility, industry and agriculture. Work package 6: Efficacy assessments of the measures implemented Work package 8: Pilot network and investment to coordinate actions to reduce the local emissions and to manage air pollution (sensors/electronic platform)							
Competences and experi the challenge addressed		In 2006 the city was declared Special Protection Area for PM10 pollution and in 2012 as Special Protection Area for NO2 since it surpassed acceptable levels regarding the air quality of these two pollutants. Given this context, the city works with the aim of reducing the emission values of these two pollutants and therefore improve air quality in the municipality, focusing in the areas of transport (public and private) and municipal facilities.							
Experience in participatin EU co-financed projects o projects.		It has been participating in several EU co-financed and international projects. The main are: It has been participating in several EU co-financed and international projects. The main are: Status organisation: partner. If argumus Ravensburg (2015 & 2017): students exchange. Status organisation: partner. If argumus Rivoli (2017): students exchange. Status organisation: partner. INRACT III (2016-2018): Agriurban: to promote healthy eating habits. Status organisation: partner.							



Total Partner Budget

PROGRAMME CO-FINANCING			Total (€)		
ERDF (€)	ERDF Co-financing rate (%)	Public Contribution (€)	Private Contribution (€)	Total Contribution (€)	Total ⊟igible Cost (€)
(a)		(b)	(c)	(d)=(b)+(c)	(e)=(a)+(d)
329,536.04	80.00%	82,384.01	0.00	82,384.01	411,920.05

Work Package	Staff Costs (€)	Office and administration (€)	Travel and accommodation (€)	External expertise and services (€)	Equipment (€)	Infrastructure and Works (€)	Sub-total (€)	Revenues (€)	Total (€)
WP 1	0.00	0.00	0.00	0.00	0.00	0.00	0.00	0.00	0.00
WP 2	21,162.00	3,174.30	6,500.00	0.00	0.00	0.00	30,836.30	0.00	30,836.30
WP 3	1,638.00	245.70	0.00	14,000.00	0.00	0.00	15,883.70	0.00	15,883.70
WP 4	6,000.00	900.00	0.00	12,000.00	0.00	0.00	18,900.00	0.00	18,900.00
WP 5	27,350.00	4,102.50	0.00	36,000.00	0.00	0.00	67,452.50	0.00	67,452.50
WP 6	43,356.00	6,503.40	0.00	14,000.00	0.00	0.00	63,859.40	0.00	63,859.40
WP 7	25,481.00	3,822.15	0.00	0.00	0.00	0.00	29,303.15	0.00	29,303.15
WP 8	14,800.00	2,220.00	0.00	0.00	28,665.00	140,000.00	185,685.00	0.00	185,685.00
WP 9	0.00	0.00	0.00	0.00	0.00	0.00	0.00	0.00	0.00
Total (€)	139,787.00	20,968.05	6,500.00	76,000.00	28,665.00	140,000.00	411,920.05	0.00	411,920.05
%of total budget	33.94%	5.09%	1.58%	18.45%	6.96%	33.99%	100.00%	0.00%	100.00%



B.2 - Associated Urban Authority (Partner 3)

UIA

Organisation name (Origi	nal)	Ajuntament de Montomès del Vallés							
Organisation name (Engli	sh)	Montornes del Valles town council - MON							
Member state		SPAIN							
Number of inhabitants		16,240							
Comments, if necessary		Correspondence table LAU - NUTS 2016, EU-28 and	EFTA/ available Candidate Count	ries. 2017					
Department(s)/unit(s)/divi	sion(s) concerned	Territory Area. Pere Pascual Mariné. Head of Area Environment Dep. & Mobility Dep. José Manuel Pérez Rodríguez. Environmental technici Josep Pérez Amatller. Mobility technician	an						
Address	Street	Av. de la Llibertat, 2	Contact Person	Position	Enviror	nmental technician			
	Post Code	08170		Title	Mr				
	Town	Montornès del Vallès		Forename	José N	lanuel			
NUTS 2 Catalur		Cataluña		Surname	Pérez	Rodríguez			
	NUTS 3	Barcelona		Email Address	perezrj	m@montornes.cat			
				Phone Number	+34	935 721 170			
Legal representative	Position	Major							
	Title	Mr							
	Forename	José Antonio							
	Surname	Montero Domínguez							
	Email Address	alcaldia@montornes.cat							
	Phone Number	+34 935 721 170							
Legal status of the organi	isation	Public	Partner type	Local pub	lic authority	/			
VAT number		ESP0813500F							
VAT recoverable		No							
Involvement in the design	phase	Gathering with several urban authorities of the shire of Vallès Oriental and some companies involved in air quality control and possible partners. Attended weekly meetings with cities partners and companies partners Phone calls and skype with cities partners and companies partners Mail conversations with cities partners and company's partners.							
Involvement in the implen	nentation phase	Montomès del Vallès participates as an Associated Urban Authority. Our technicians and experience in air quality management, will help to achieve the goals of the project. We are involved in all the work packages, some of them in more participation than the other ones. The main work packages we are involved are: Work package 5: Definition and efficacy assessments of the measures implemented: by regional authority, by Barcelona metropolitan area, by the networking of AIR-e NET Work package 6: Participative co- design with wider group of stakeholders of pollution abatement actions (Granollers, Mollet, Montornès)							
Competences and experi the challenge addressed		Work Group + air-noise. Network of Cities and villages towards SustainabilityDB Supramunicipal table for air quality Network of atmospheric collectors DB European Symposium on air quality noise and health effects in urban agglomerations 2015 Historical data in continuous of PM10, and campaigns data of VOCs, NOx Studies VOCs and odors UPC Items local A21 and Action Plan Need of the project to know what actions to implement are efficient locally Sufficient competences to approach the project							
Experience in participatin EU co-financed projects of projects.		None							



Total Partner Budget

PROGRAMME CO-FINANCING			Total (€)		
ERDF(€)	ERDF Co-financing rate (%)	Public Contribution (€)	Total Contribution (€)	Total ⊟igible Cost (€)	
(a)		(b)	(c)	(d)=(b)+(c)	(e)=(a)+(d)
159,140.80	80.00%	39,785.20	0.00	39,785.20	198,926.00

Work Package	Staff Costs (€)	Office and administration (€)	Travel and accommodation (€)	External expertise and services (€)	Equipment (€)	Infrastructure and Works (€)	Sub-total (€)	Revenues (€)	Total (€)
WP 1	0.00	0.00	0.00	0.00	0.00	0.00	0.00	0.00	0.00
WP 2	9,813.00	1,471.95	2,000.00	0.00	0.00	0.00	13,284.95	0.00	13,284.95
WP 3	1,000.00	150.00	0.00	6,000.00	0.00	0.00	7,150.00	0.00	7,150.00
WP 4	3,500.00	525.00	0.00	0.00	0.00	0.00	4,025.00	0.00	4,025.00
WP 5	16,000.00	2,400.00	0.00	18,000.00	0.00	0.00	36,400.00	0.00	36,400.00
WP 6	20,000.00	3,000.00	0.00	12,000.00	0.00	0.00	35,000.00	0.00	35,000.00
WP 7	11,887.00	1,783.05	0.00	0.00	0.00	0.00	13,670.05	0.00	13,670.05
WP 8	10,200.00	1,530.00	0.00	0.00	18,666.00	59,000.00	89,396.00	0.00	89,396.00
WP 9	0.00	0.00	0.00	0.00	0.00	0.00	0.00	0.00	0.00
Total (€)	72,400.00	10,860.00	2,000.00	36,000.00	18,666.00	59,000.00	198,926.00	0.00	198,926.00
%of total budget	36.40%	5.46%	1.01%	18.10%	9.38%	29.66%	100.00%	0.00%	100.00%



Project Acronym	: AIRe NET
-----------------	------------

B.2 - Associated	Urban Authorit	ty (Pa	rtner 4)						
Organisation name (Origin	nal)	Diputac	ció de Barcelona -	DIBA					
Organisation name (Englis	sh)	Barcelo	ona Provincial Cou	ncil - DIBA					
Member state		SPAN							
Number of inhabitants			5,576,037						
Comments, if necessary									
Department(s)/unit(s)/divis	sion(s) concerned	The unit of the ai	t responsible for t		ffice of Environmental	Assessment a	nd Management. Its	fundament	ties of territory. Ial mission is the improvement of the Quality form in order to manage the data at the
Address	Street	Rambla	a de Catalunya, 12	26	Contact Per	son	Position	Manag	ger of the Environment Department
	Post Code	08008					Title	Ms	
	Town	Barcelo	ona				Forename	Inma	
	NUTS 2	Cataluñ	ĭa				Surname	Pruna	González
	NUTS 3	Barcelo	ona				Email Address	prunag	gi@diba.cat
							Phone Number	+34	934 022 485
Legal representative	Position	Preside	ent						
	Title	Ms							
	Forename	Mercè							
	Surname	Conesa	a Pagès						
	Email Address	preside	encia@diba.cat						
	Phone Number	+34	934 049 210						
Legal status of the organis	sation	Public			Par	rtner type	Local pu	blic authorit	iy
VAT number		P08000	000B						
VAT recoverable		No							
Involvement in the design	phase	informa	tion technologies,	an expert in management o	f municipal databases	s of the OA and	the person in charg	e of manag	a atmospheric pollution, two experts in ement of European funds of Department of ion of all the Municipalities involved.
procedures and responsibilities We will be responsible for the pl publications and establish the d			bilities, strategic meetings a r the planning, programming h the divulgation in the socia g of environmental data, the	and ensure the effective g and implementation of al networks. Office of Activities (OA)	e participation of all communi	of all the partners in cation activities, will	the project. promote, co	of the steering committee, coordinate the oordinate, design and produce the manage the data at the municipal level. It will	
Competences and experie the challenge addressed?		DIBA supports municipalities for the analysis of air quality and the development of studies for more than 40 years It has mobile units with automatic analyzers and manuals of atmospheric pollutants, specific units for the capture of particles, conducts studies and supports the municipalities for the drafting of plans to improve the quality of the air The Office of Activities has the GIA platform deployed in the territory. From 17 municipalities which are in the project, 12 have implanted the GIA							
Experience in participatin EU co-financed projects o projects.		H2020: MAYOR: EURON	IS IN ACTION Emp NET 50-50 MAX Ro	ng resilience. Opportunities a poering supporting structure II-out of 50/50 initiative to un Surpassing Energy Targets t	of the Covenant of May clock energy saving in	ors to assist L schools and o	ocal Authorities, 20' ther public buildings	14. Partner.	change, 2016. Lead partner. ad partner.



Total Partner Budget

PROGRAMME CO-FINANCING			Total (€)		
ERDF(€)	ERDF Co-financing rate (%)	Public Contribution (€)	Total ⊟igible Cost (€)		
(a)		(b)	(c)	(d)=(b)+(c)	(e)=(a)+(d)
416,999.64	80.00%	104,249.91	0.00	104,249.91	521,249.55

Work Package	Staff Costs (€)	Office and administration (€)	Travel and accommodation (€)	External expertise and services (€)	Equipment (€)	Infrastructure and Works (€)	Sub-total (€)	Revenues (€)	Total (€)
WP 1	0.00	0.00	0.00	0.00	0.00	0.00	0.00	0.00	0.00
WP 2	74,270.00	11,140.50	1,030.00	23,850.00	0.00	0.00	110,290.50	0.00	110,290.50
WP 3	58,490.00	8,773.50	3,000.00	52,360.00	8,000.00	0.00	130,623.50	0.00	130,623.50
WP 4	3,200.00	480.00	0.00	0.00	0.00	0.00	3,680.00	0.00	3,680.00
WP 5	7,201.00	1,080.15	0.00	35,965.00	0.00	0.00	44,246.15	0.00	44,246.15
WP 6	3,524.00	528.60	0.00	0.00	0.00	0.00	4,052.60	0.00	4,052.60
WP 7	45,680.00	6,852.00	2,000.00	0.00	0.00	0.00	54,532.00	0.00	54,532.00
WP 8	10,152.00	1,522.80	0.00	0.00	122,150.00	40,000.00	173,824.80	0.00	173,824.80
WP 9	0.00	0.00	0.00	0.00	0.00	0.00	0.00	0.00	0.00
Total (€)	202,517.00	30,377.55	6,030.00	112,175.00	130,150.00	40,000.00	521,249.55	0.00	521,249.55
%of total budget	38.85%	5.83%	1.16%	21.52%	24.97%	7.67%	100.00%	0.00%	100.00%



B.3 - Delivery Partner (Partner 5)

Organisation name (Origir	nal)	THIGIS	SERVEIS AVBIENTALS, S.L.							
Organisation name (Englis	sh)	THIGIS	SERVEIS AVBIENTALS, S.L TH							
Member state		SPAIN								
Department(s)/unit(s)/divis	sion(s) concerned	develop Geoser	in objective of Thigis Serveis Ambientals is to ment and consultancy and environmental edu vices (headed by Xavier Serra) and education ent Marathon and those sections concerning	ication. (headed by La	aia Serra) departments	will be invo	lved in the Pr			
Address	Street	Bassol	s,26	Cor	ntact Person	Position		Adminis	strator	
	Post Code	08026				Title		Mr		
	Town	Barcelo	na			Forename		Xavier		
	NUTS 2	Cataluña				Surname		Serra S	ellarès	
	NUTS 3	Barcelo	na			Email Add	ress	xavier.s	erra@thigis.com	
						Phone Nu	nber	+34	935 330 308	
Legal representative	Position	Adminis	strator							
	Title	Mr								
	Forename	Xavier								
	Surname	Serra Sellarès								
	Email Address	xavier.serra@thigis.com								
	Phone Number	+34	935 330 308							
Legal status of the organis	sation	Private			Partner type		Enterprise			
VAT number		ES B65	655144							
VAT recoverable		Yes	Yes							
Involvement in the design	phase	It includes: - Identification and review of current European projects related to support policy makers to improve air quality. - Project management design attending partnership contributions - Education, participation and communication procedures design. Ej. Development and monitoring of the participation and communicational activities. Coordination of the Air Pollution Abatement Marathon. Regular meetings with to the three participating Municipalities to inform about the project.								
			Thigis has the delegation of the AIRe NET project management given the scope of the project and the need of the MUA and the associated authorities to organize the governance of the project with the other 14 municipalities. The structure, responsibilities and procedures for the day to day management, quality and risk management will be carried by Thigis. In the WP 3 and WP 5 Thigis will design and will carry the Air Pollution Abatement Marathon to boost participatory approaches to reduce local emissions. The general objective is to raise awareness on air pollution and make the population of the 17 municipalities aware of the advantages that can generate the measures to reduce the use of private vehicles and other emitting centers.							
the challenge addressed? App - exper Planti			WmOOs: http://www.atmoos.com \pp - web citizen science platform design and development. It drives users through air quality knowledge. Under an educational scope, alumni from Barcelona can xperiment with their mobility patterns (Aj. Barcelona) Planttes: http:// www.planttes.com \pp - web citizen science platform design and development. Pollen presence maps to avoid allergic episodes through user reports (Aerobiological Information Point, JAB)							
Experience in participatine EU co-financed projects of projects.		evolutio	oment of the Landfill Monitoring proposal for th in through time. Awarded 2nd place. 2017 and 2018 we have made the CAMPAÑA VPOSE project of the MED program of the EU.							



Total Partner Budget

PROGRAMME CO-FINANCING			Total (€)		
ERDF(€)	ERDF Co-financing rate (%)	Public Contribution (€)	Private Contribution (€)	Total Contribution (€)	Total ⊟igible Cost (€)
(a)		(b)	(c)	(d)=(b)+(c)	(e)=(a)+(d)
267,094.08	80.00%	0.00	66,773.52	66,773.52	333,867.60

Work Package	Staff Costs (€)	Office and administration (€)	Travel and accommodation (€)	External expertise and services (€)	Equipment (€)	Infrastructure and Works (€)	Sub-total (€)	Revenues (€)	Total (€)
WP 1	0.00	0.00	0.00	0.00	0.00	0.00	0.00	0.00	0.00
WP 2	134,266.00	20,139.90	4,000.00	0.00	0.00	0.00	158,405.90	0.00	158,405.90
WP 3	16,805.00	2,520.75	0.00	51,000.00	12,000.00	0.00	82,325.75	0.00	82,325.75
WP 4	4,700.00	705.00	0.00	0.00	0.00	0.00	5,405.00	0.00	5,405.00
WP 5	13,200.00	1,980.00	0.00	0.00	0.00	0.00	15,180.00	0.00	15,180.00
WP 6	23,543.00	3,531.45	0.00	0.00	0.00	0.00	27,074.45	0.00	27,074.45
WP 7	4,560.00	684.00	0.00	0.00	0.00	0.00	5,244.00	0.00	5,244.00
WP 8	4,550.00	682.50	0.00	0.00	35,000.00	0.00	40,232.50	0.00	40,232.50
WP 9	0.00	0.00	0.00	0.00	0.00	0.00	0.00	0.00	0.00
Total (€)	201,624.00	30,243.60	4,000.00	51,000.00	47,000.00	0.00	333,867.60	0.00	333,867.60
%of total budget	60.39%	9.06%	1.20%	15.28%	14.08%	0.00%	100.00%	0.00%	100.00%



B.3 - Delivery Partner (Partner 6)

Organisation name (Origir	nal)	Barcelo	ona Supercomputir	ng Center- Centro Nacional	de Supercomputa	ción (BSC)					
Organisation name (Englis	sh)	Barcelo	ona Supercomputir	ng Center - BSC							
Member state		SPAIN									
Department(s)/unit(s)/divis	sion(s) concerned	conduct System	ts multi-facet rese	arch in Earth-system mode	lling. The BSC-ES	units involved in th	ne project are /	Atmospheric	Compo	SC Earth Sciences department (BSC-ES) osition (air quality modelling) and Earth lez (postdoc researcher) and Carles Tena	
Address	Street	Jordi Gi	irona 29		Contact	Person	Position	I	Postdoo	ctoral researcher	
	Post Code	08034					Title	1	Mr		
	Town	Barcelo	ona				Forename	I	Marc		
	NUTS 2	Cataluñ	ia				Surname	(Guevara	a	
	NUTS 3	Barcelo	na				Email Addre	ess	marc.gı	uevara@bsc.es	
							Phone Num	ber	+34	934 137 725	
Legal representative Position Director Of BSC											
Title											
	Forename	Mateo									
	Surname	Valero (Cortés								
	Email Address	mateo.v	valero@bsc.es								
	Phone Number	+34	934 134 053								
Legal status of the organis	sation	Public				Partner type	0	ther			
VAT number		ES S08	00099D								
VAT recoverable		Partly									
Involvement in the design	phase	quality (e.g. LIFE-IP PREF		election of the air q	uality measures p	proposed to be	implemente	ed, (iii) i	ed to support policy makers to improve air dentification of the emission inventory	
Involvement in the implem	entation phase	with the contribu	aim of identifying ution (WP4, activitie	and characterising emission	on sources (WP4, a ing the potential in	activity XX), assess plementation of a	sing regional a ir quality plans	and urban air s (WP5, activi	r pollutio ity ZZ). 1	I, emission and air quality modelling tools on levels and quantifying source The ES-BSC knowledge transfer team will WP3, T3.6).	
Competences and experie the challenge addressed?		Iation to The ES-BSC has a wide experience in running air quality modelling systems for assessment, forecasti department has developed multiple services for public administrations such as the CALIOPE air quality for Europe and Spain, and the AIRE forecasting system (www.aire.cdmxgob.mx/pronostico-aire/), deve Mexico City.					/system (ww	w.bsc.e	es/caliope), which delivers forecast products		
Experience in participating in and/or managing EU co-financed projects or other international projects. The expertise of the ES-BSC in air quality (FP7-SPACE-2009-1, partner), ACTRIS (F INFRASTRUCTURES-2012-1, partner), A CAWS_81 (ECMWF/COPERNICUS/2017)				ner), ACTRIS (FP7-INFRAS 12-1, partner), ACTRIS-2 (H	TRUCTURES-201 2020-INFRAIA-201	0-1, partner), APPI	RAISAL (FP7-E	ENV-2012-or	ne-stag	e, partner), IS-ENES2 (FP7-	
Total Partner Budget											

PROGRAMME CO-FINANCING			Total (€)		
ERDF(€)	ERDF Co-financing rate (%)	Public Contribution (€)	Total ⊟igible Cost (€)		
(a)			(c)	(d)=(b)+(c)	(e)=(a)+(d)
358,919.04	80.00%	89,729.76	0.00	89,729.76	448,648.80



Work Package	Staff Costs (€)	Office and administration (€)	Travel and accommodation (€)	External expertise and services (€)	Equipment (€)	Infrastructure and Works (€)	Sub-total (€)	Revenues (€)	Total (€)
WP 1	0.00	0.00	0.00	0.00	0.00	0.00	0.00	0.00	0.00
WP 2	23,444.00	3,516.60	3,000.00	0.00	0.00	0.00	29,960.60	0.00	29,960.60
WP 3	23,020.00	3,453.00	0.00	0.00	0.00	0.00	26,473.00	0.00	26,473.00
WP 4	189,588.00	28,438.20	0.00	0.00	0.00	0.00	218,026.20	0.00	218,026.20
WP 5	127,080.00	19,062.00	0.00	0.00	26,000.00	0.00	172,142.00	0.00	172,142.00
WP 6	1,100.00	165.00	0.00	0.00	0.00	0.00	1,265.00	0.00	1,265.00
WP 7	680.00	102.00	0.00	0.00	0.00	0.00	782.00	0.00	782.00
WP 8	0.00	0.00	0.00	0.00	0.00	0.00	0.00	0.00	0.00
WP 9	0.00	0.00	0.00	0.00	0.00	0.00	0.00	0.00	0.00
Total (€)	364,912.00	54,736.80	3,000.00	0.00	26,000.00	0.00	448,648.80	0.00	448,648.80
%of total budget	81.34%	12.20%	0.67%	0.00%	5.80%	0.00%	100.00%	0.00%	100.00%



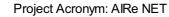
B.3 - Delivery Partner (Partner 7)

Organisation name (Origi	22)	Agoncia Estatal Consoio	Superior de Investigaciones Ci	iontíficos (CSIC)						
organisation name (origi	nai)	Agencia Estatal Consejo	Superior de investigaciones ci							
Organisation name (Englis	sh)	CSIC (Spanish National I	Research Council)							
Member state		SPAN								
Department(s)/unit(s)/divi	sion(s) concerned	CSIC is Spain's largest public research institution, and ranks third among Europe's research organization. CSIC has 123 Institutes spread across the country. Within CSIC, the Institute of Environmental Assessment and Water research (IDAEA) has a large experience in air quality science and technology, particularly aimed at the understanding the chemical and physical processes responsible for the emission, transport, fate and removal of atmospheric pollutants with impact on human health.								
Address	Street	Serrano, 117		Contact Person	Position	Tenure	d Scientist			
	Post Code	28006			Title	Mr				
	Town	Madrid			Forename	Fulvio				
	NUTS 2	Comunidad de Madrid			Surname	Amato				
	NUTS 3	Madrid			Email Address	fulvio.a	mato@idaea.csic.es			
					Phone Number	+34	934 006 129			
Legal representative	Position	Vice-president for Scienti h	ific and Technical Researc							
	Title	Mr								
	Forename	Jesús								
	Surname	Marco de Lucas								
	Email Address	vicyt@csic.es								
	Phone Number	+34 915 681 685								
Legal status of the organi	sation	Public		Partner type	Higher edu	ucation an	d research			
VAT number		Q2818002D								
VAT recoverable		Partly								
Involvement in the design	phase			es to improve air quality in collal tt-up to evaluate the effectivenes			d the BSC partner, responsible for the regional air quality.			
Involvement in the implem	nentation phase	art instrumentation and re	eceptor modelling (PMF) which es related to monitoring campai	isures to improve air quality both will be crucial to validate the dis gns in cities in order to evaluate	persion modelling resul	ts of the B				
Competences and experie the challenge addressed?		The CSIC group is an international reference in air quality monitoring and evaluation of improvement measures. More than 500 publications on air quality. CSIC provides external expert support to environmental authorities and participates in the workgroup on particulate matter of the Clean Air For Europe (CAFE) program of the DG Environment for the evaluation of the EU air quality directives. CSIC members work on EC and UNECE experts groups to assess policy actions on air quality.								
Experience in participatin EU co-financed projects o projects.		CSIC led two LIFE+ projects focused on design and evaluation of measures to improve air quality outdoor and in the subway system (AIRUSE and IMPROVE projects). CSIC members are included in the Scientific Assessing Committee of WHO REVIHAAP and WHO HRAPIE projects, as well as the APHEKOM and MEDHISS projects to assess on air quality to health related studies.								
Total Partner Budget										

PROGRAMME CO-FINANCING			CONTRIBUTION					
ERDF(€)	ERDF Co-financing rate (%)	Public Contribution (€)	Private Contribution (€)	Total Contribution (€)	Total ⊟igible Cost (€)			
(a)		(b)	(c)	(d)=(b)+(c)	(e)=(a)+(d)			
429,117.80	80.00%	107,279.45	0.00	107,279.45	536,397.25			



Work Package	Staff Costs (€)	Office and administration (€)	Travel and accommodation (€)	External expertise and services (€)	Equipment (€)	Infrastructure and Works (€)	Sub-total (€)	Revenues (€)	Total (€)
WP 1	0.00	0.00	0.00	0.00	0.00	0.00	0.00	0.00	0.00
WP 2	26,182.00	3,927.30	300.00	3,023.00	0.00	0.00	33,432.30	0.00	33,432.30
WP 3	16,150.00	2,422.50	2,000.00	1,000.00	0.00	0.00	21,572.50	0.00	21,572.50
WP 4	161,877.00	24,281.55	1,000.00	2,500.00	32,821.00	0.00	222,479.55	0.00	222,479.55
WP 5	139,497.00	20,924.55	1,000.00	2,500.00	32,821.00	0.00	196,742.55	0.00	196,742.55
WP 6	7,050.00	1,057.50	0.00	0.00	0.00	0.00	8,107.50	0.00	8,107.50
WP 7	493.00	73.95	0.00	0.00	0.00	0.00	566.95	0.00	566.95
WP 8	10,866.00	1,629.90	1,000.00	0.00	40,000.00	0.00	53,495.90	0.00	53,495.90
WP 9	0.00	0.00	0.00	0.00	0.00	0.00	0.00	0.00	0.00
Total (€)	362,115.00	54,317.25	5,300.00	9,023.00	105,642.00	0.00	536,397.25	0.00	536,397.25
%of total budget	67.51%	10.13%	0.99%	1.68%	19.69%	0.00%	100.00%	0.00%	100.00%



B.3 - Delivery Partner (Partner 8)

UIA

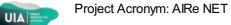
Organisation name (Origi	nal)	Genera	litat de Catalunya								
Organisation name (Englis	sh)	Govern	ment of Catalonia								
Member state		SPAIN									
Department(s)/unit(s)/divi	sion(s) concerned	pollutar The De	nts emissions. partment of Agricu	ral for the prevention and co liture will work with rural ago titons Department which pro	ents who have o	ompetences of fire p	ermits whe	n agricultures	want to b		
Address	Street	Diagon	al 523-525		Cont	act Person	Position		Subdire heric Pc	ctorate of Prevention and Control of Atmosp Illution	
	Post Code	08029					Title		Ms		
	Town	Barcelo	ona]		Forenam	e	Mònica		
	NUTS 2	Catalur	ĩa]		Surname	[Cuen LI	acuna	
	Barcelo	ona]		Email Ade	dress	monica.	.cuen@gencat.cat		
							Phone Nu	Imber	+34	934 445 124	
Legal representative	Position		Director-General	of Prevention and Control							
	Title	Ms]						
	Forename	Isabel]						
	Surname	Hernan	dez Cardona]						
	Email Address	Isabel.h	nernandezc@geno	cat.cat]						
	Phone Number	+34	934 445 000								
Legal status of the organi	sation	Public				Partner type		Regional pub	olic autho	prity	
VAT number		S08110	001G								
VAT recoverable		Yes									
Involvement in the design	phase	The pro control,	posed lines are th		evelopment of pi	lot new tools and me	chanisms f	or sharing info	ormation	the aim of being practical. and coordination for the improvement of stry, activity of agricultural-vegetable	
Involvement in the implem	nentation phase	It will disseminate the air quality information, forecast and measures to be taken in case of high pollution episode. We will develop the pilot IT systems for air quality network control and the improvement in the coordination to implement the networking decision support system for air quality management (WP7) to resolve market and policy fragmentation. The IT System will permit an updated and coordinated inventory of stationary sources: industrial and agriculture. With the Diputacion de Barcelona there will be developed an IT software to share information between municipalities and the regional authority. Besides, the Agricultural Department will develop a new IT system to manage the permits for risk of air pollution episodes.									
Competences and experi the challenge addressed?		ofsour	ces that allow us t	o define the most appropria	ite measures. G	iven the problem of a	tmospheric	pollution in Va	alles are	essary to carry out a good characterization a, it is necessary to have a small-scale ool for managing episodes of pollution.	
Experience in participatin EU co-financed projects o projects.	From the General Directorate of Environmental Quality and Climate Change we have collaborated in the CITI-SENSE, CAPTOR, AIRUSE, BREATHE and PASTA projects										

Total Partner Budget

PROGRAMME CO-FINANCING			CONTRIBUTION		Total (€)	
ERDF(€)	ERDF Co-financing rate (%)	Public Contribution (€)	Private Contribution (€)	Total Contribution (€)	Total ⊟igible Cost (€)	
(a)		(b)	(C)	(d)=(b)+(c)	(e)=(a)+(d)	
744,778.04	80.00%	186,194.51	0.00	186,194.51	930,972.55	



Work Package	Staff Costs (€)	Office and administration (€)	Travel and accommodation (€)	External expertise and services (€)	Equipment (€)	Infrastructure and Works (€)	Sub-total (€)	Revenues (€)	Total (€)
WP 1	0.00	0.00	0.00	0.00	0.00	0.00	0.00	0.00	0.00
WP 2	54,719.00	8,207.85	2,300.00	0.00	0.00	0.00	65,226.85	0.00	65,226.8
WP 3	25,800.00	3,870.00	0.00	0.00	0.00	0.00	29,670.00	0.00	29,670.00
WP4	36,675.00	5,501.25	0.00	0.00	0.00	0.00	42,176.25	0.00	42,176.25
WP 5	15,850.00	2,377.50	0.00	0.00	0.00	0.00	18,227.50	0.00	18,227.50
WP 6	19,800.00	2,970.00	0.00	17,000.00	0.00	0.00	39,770.00	0.00	39,770.00
WP 7	129,104.00	19,365.60	0.00	60,000.00	0.00	0.00	208,469.60	0.00	208,469.60
WP 8	28,029.00	4,204.35	0.00	0.00	463,199.00	32,000.00	527,432.35	0.00	527,432.35
WP 9	0.00	0.00	0.00	0.00	0.00	0.00	0.00	0.00	0.00
Total (€)	309,977.00	46,496.55	2,300.00	77,000.00	463,199.00	32,000.00	930,972.55	0.00	930,972.5
%of total budget	33.30%	4.99%	0.25%	8.27%	49.75%	3.44%	100.00%	0.00%	100.00%



B.3 - Delivery Partner (Partner 9)

Organisation name (Origi	nal)	BUSUP	TECHNOLOG	GIES SL							
Organisation name (Englis	sh)	BUSUP	TECHNOLOG	GIES SL							
Member state		SPAIN									
Department(s)/unit(s)/divi	sion(s) concerned	(suburb Manage	an areas), es	Development. They will be	Iblic transport is li	mited or non-existent	BusUp tea	im involved in	the proje	ect: co-fou	in medium-distance travel nder and CIO; COO and Country as dissemination and operational
Address	Street	Carrer F	Plom 25		Cor	itact Person	Position		Co-fou	nder and	CIO
	Post Code	08038					Title		Ms		
	Town	Barcelo	na				Forenam	ie	Eva		
	NUTS 2	Cataluñ	a				Surname	Ð	Romag	gosa	
NUTS 3 Barcelona			na				Email Ad	ldress	eva@b	usup.con	ı
							Phone N	umber	+34	607 36	3 036
Legal representative	Position	CEO									
Title Mr											
Forename											
	Surname	Stoffel F	ernandes								
	Email Address	rui@bus	sup.com								
	Phone Number	+34	650 369 193								
Legal status of the organi	sation	Private				Partner type		SME			
VAT number		B66864307									
VAT recoverable		Yes									
Involvement in the design	phase	We wou	Id be able to o	contribute in the proposal de	finition phase, bo	th in the project defini	tion, the pa	rtner search a	and the pr	oposal w	riting
Involvement in the implem	nentation phase	network We have	ing measures e experience i	: design a new tool/method	approach. tives and in imple	ementing bus-sharing	mobilitysc	olutions for bo			oordination to implement the (https://estiuesteu.busup.com),
Competences and experiences in relation to the challenge addressed? Major relevant experience related to the project: Pilot AMB-Baix Llobregat (Barcelona, ES). Attending the mobility needs of up to 13K employees by providing of and Business Parks. Catalan Youth Agency (ES). Attending the mobility needs of up to 10K youngsters attending the governmental shared routes.											
Experience in participatin EU co-financed projects o projects.		BUSUP (H2020-SMEINST-2-2016-2017-757004). LEAD. "Multi-platform On-demand Crowdsourced Bus Transportation for Smart City Mobility". INCLUSION (H2020-MG-2017-SingleStage-INEA-770115). PARTNER. Title: "Towards more accessible and iNCLUSIve mObility solutions for EuropeaN prioritised areas". Furthermore, Eva Romagosa, has a personal experience of more than 10 years of experience in coordinating EU R&D funded projects (FP5, FP6, FP7 & H2020).									
Total Partner Budget											
PROGRAMME CO-FINA	PROGRAMME CO-FINANCING					CONTRIBUTION					Total (€)

PROGRAMME CO-FINANCING			CONTRIBUTION		Total (€)
ERDF(€) ERDF Co-financing rate (%)		Public Contribution (€)	Private Contribution (€)	Total Contribution (€)	Total ⊟igible Cost (€)
(a)	(a)		(c)	(d)=(b)+(c)	(e)=(a)+(d)
140,741.52	80.00%	0.00	35,185.38	35,185.38	175,926.90



Work Package	Staff Costs (€)	Office and administration (€)	Travel and accommodation (€)	External expertise and services (€)	Equipment (€)	Infrastructure and Works (€)	Sub-total (€)	Revenues (€)	Total (€)
WP 1	0.00	0.00	0.00	0.00	0.00	0.00	0.00	0.00	0.00
WP 2	9,749.00	1,462.35	2,125.00	0.00	0.00	0.00	13,336.35	0.00	13,336.35
WP 3	1,000.00	150.00	0.00	32,000.00	0.00	0.00	33,150.00	0.00	33,150.00
WP 4	0.00	0.00	0.00	0.00	0.00	0.00	0.00	0.00	0.00
WP 5	56,851.00	8,527.65	0.00	0.00	0.00	0.00	65,378.65	0.00	65,378.65
WP 6	48,252.00	7,237.80	0.00	0.00	0.00	0.00	55,489.80	0.00	55,489.80
WP 7	7,454.00	1,118.10	0.00	0.00	0.00	0.00	8,572.10	0.00	8,572.10
WP 8	0.00	0.00	0.00	0.00	0.00	0.00	0.00	0.00	0.00
WP 9	0.00	0.00	0.00	0.00	0.00	0.00	0.00	0.00	0.00
Total (€)	123,306.00	18,495.90	2,125.00	32,000.00	0.00	0.00	175,926.90	0.00	175,926.90
%of total budget	70.09%	10.51%	1.21%	18.19%	0.00%	0.00%	100.00%	0.00%	100.00%

B.3 - Delivery Partner (Partner 10)

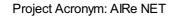
UIA

Organisation name (Origin	nal)	CTRL4	ENVIRO, S.L.							
Organisation name (Englis	sh)	CTRL4	ENVIRO, S.L.	· CTRL4						
Member state		SPAIN								
Department(s)/unit(s)/divis	sion(s) concerned	counting	g and analytics	solutions using real time ana	lysis of images	s from different type of v	video camera	as. It uses late	est artificial	range of people and vehicle detection, intelligence techniques to provide t. will be in charge of current project
Address	Street	c/ Filado	ors, 15		Cor	ntact Person	Position		CEO	
	Post Code	25200					Title		Mr	
	Town	Cervera]		Forename		Anton	
	NUTS 2	Cataluñ	а		Surname Gomà H		Gomà Hug	uet		
	NUTS 3	Lleida					Email Addr	ress	anton.gom	a@ctrl4enviro.com
							Phone Nur	mber	+34 93	35 868 760
Legal representative Position CEO										
Title										
Forename Anton Surname Gomà Huguet										
	Email Address	anton.go	oma@ctrl4en\	iro.com						
	Phone Number	+34	935 868 760							
Legal status of the organis	sation	Private				Partner type	:	SME		
VAT number		ES-B25	611542							
VAT recoverable		Yes								
Involvement in the design	phase			s expertise in the use of sense ce about feasible and effective			re and classi	ify urban mob	ilityflows. H	lence, its involvement in the design
Involvement in the implem	entation phase	on-site o		the hardware and the software						the direction and coordination during the
the challenge addressed? hardware outdoor i Legal requirements				e of C4E is the fact that the con eal field conditions, dealing wit garding Personal Data Protect rusted for and used to public p	h rough enviro tion have been	nments such cold, rain successfully managed	n, snow, hot,	pollution and	vandalism.	ide expertise on deployment of
EU co-financed projects or other international 2016: H2020 SME II 2014-2016: Fluidra 2007-2009: UAB + 0			2020 SME Ins)16: Fluidra + I)09: UAB + C4	d and participated in the followi trument phase I for a transport dospital Clínic de Barcelona + E: Research project on swimm ther founded projects as memi	project. Lead p Universitat Aut ing pool air po	partner iònoma de Barcelona (Illution from Dinsinfecti			oject on sw	imming pool monitoring. Partner
Total Partner Budget										
PROGRAMME CO-FINANCING					CONTRIBUTION				Total (€)	

PROGRAMME CO-FINANCING			CONTRIBUTION					
ERDF(€)	ERDF Co-financing rate (%)	Public Contribution (€)	Private Contribution (€)	Total Contribution (€)	Total ⊟igible Cost (€)			
(a)		(b)	(c)	(d)=(b)+(c)	(e)=(a)+(d)			
203,283.04	80.00%	0.00	50,820.76	50,820.76	254,103.80			



Work Package	Staff Costs (€)	Office and administration (€)	Travel and accommodation (€)	External expertise and services (€)	Equipment (€)	Infrastructure and Works (€)	Sub-total (€)	Revenues (€)	Total (€)
WP 1	0.00	0.00	0.00	0.00	0.00	0.00	0.00	0.00	0.00
WP 2	13,143.00	1,971.45	2,600.00	0.00	0.00	0.00	17,714.45	0.00	17,714.45
WP 3	1,700.00	255.00	0.00	2,300.00	0.00	0.00	4,255.00	0.00	4,255.00
WP 4	4,969.00	745.35	0.00	0.00	0.00	0.00	5,714.35	0.00	5,714.35
WP 5	114,617.00	17,192.55	0.00	30,000.00	58,926.00	0.00	220,735.55	0.00	220,735.55
WP 6	1,003.00	150.45	0.00	0.00	0.00	0.00	1,153.45	0.00	1,153.45
WP 7	3,940.00	591.00	0.00	0.00	0.00	0.00	4,531.00	0.00	4,531.00
WP 8	0.00	0.00	0.00	0.00	0.00	0.00	0.00	0.00	0.00
WP 9	0.00	0.00	0.00	0.00	0.00	0.00	0.00	0.00	0.00
Total (€)	139,372.00	20,905.80	2,600.00	32,300.00	58,926.00	0.00	254,103.80	0.00	254,103.80
%of total budget	54.85%	8.23%	1.02%	12.71%	23.19%	0.00%	100.00%	0.00%	100.00%



B.3 - Delivery Partner (Partner 11)

UIA

Organisation name (Origir	nal)	UNIVERSITAT POLITECNICADE CATALUNYA IN LAB	3 UPC.					
Organisation name (Englis	sh)	UNIVERSITAT POLITECNICADE CATALUNYA- InLU	PC					
Member state		SPAIN						
Department(s)/unit(s)/divis	sion(s) concerned	The Universitat Politècnica de Catalunya (UPC) is a p participation in this proposal will be through the inLat group, specialized in using traffic simulation modellin	FIB, the Barcelona School of Inform	natics innova	tion and resea	arch Iab	. In particular, the Smart Mobility research	
Address	Street	C/Jordi Girona, 31	Contact Person	Position	:	Smart (Cities / Mathematical Programming, Logistic	
	Post Code	08034		Title	1	Ms		
	Town	Barcelona		Forename		MPaz		
	NUTS 2	Cataluña		Surname Email Address	1	Linares	Herreros	
	NUTS 3	Barcelona			ress	mari.pazlinares@upc.edu		
				Phone Nur	mber	+34	934 011 019	
Legal representative	Position	Rector						
	Title	Mr						
	Forename	Francesc						
	Surname	Torres Torres						
	Email Address	rector@upc.edu						
	Phone Number	+34 934 016 101						
Legal status of the organis	sation	Public	Partner type		Higher educat	ion and	l research	
VAT number		ESQ0818003F						
VAT recoverable		No						
Involvement in the design	phase	UPC (inLab FIB) is actively involved in the project proposal from the first beginning. UPC incorporates to the proposal design its knowledge and expertise about how to use traffic simulation modelling to evaluate mobility policies as well as the suitable timing and tasks organization (from the technical point of view) in order to achieve the agreed objectives. In addition, UPC brings to the consortium its background in the European projects proposals preparation.						
Involvement in the implem	ientation phase	UPC (inLab FIB) will lead the WP4 task 4.2. Traffic modelling related to the development of a traffic simulation model of the selected area of study including the First Crown of the Barcelona Metropolitan Area. This development consists in the construction of the network (including all the needed details to emulate the private and public transport), the demand analysis (using origin-destination matrices built from mobile data) and the calibration process (including speed data from floating car data). UPC also will contribute in WP5, in particular in task 5.2. Modelling assessment of permanent strategies with the emulation of the proposed traffic policies using the model developed in Task 4.2.						
Competences and experie the challenge addressed?		UPC is currently involved in the Barcelona Virtual Mob been developed in the 1st phase (2017). In the AIR-e model of the proposed area of study. This will allow a	NET project, UPC will take advantage	ge of the poss	sibility to start	from thi	s BCN model by integrating it with the	
Experience in participating in and/or managing EU co-financed projects or other international projects.		Bridging the Interoperability Gap of the Internet of Things (BIG IoT). (2016-2018). UPC is leading the piloting work package, coordinating the Barcelona pilot related with traffic monitoring, parking and bus monitoring using infrastructure based traffic detectors to measure speed, car count and related parameters Connected Car Barcelona Simulative Evaluation Project (2014/16) and Simulative evaluation of a cooperative urban mobility concept (2014/15). CARNET project funded by Volkswagen Research						
Total Partner Budget								

PROGRAMME CO-FINANCING			CONTRIBUTION		Total (€)
ERDF(€)	ERDF Co-financing rate (%)	Public Contribution (€)	Private Contribution (€)	Total Contribution (€)	Total ⊟igible Cost (€)
(a)		(b)	(c)	(d)=(b)+(c)	(e)=(a)+(d)
449,127.00	80.00%	112,281.75	0.00	112,281.75	561,408.75



Work Package	Staff Costs (€)	Office and administration (€)	Travel and accommodation (€)	External expertise and services (€)	Equipment (€)	Infrastructure and Works (€)	Sub-total (€)	Revenues (€)	Total (€)
WP 1	0.00	0.00	0.00	0.00	0.00	0.00	0.00	0.00	0.00
WP 2	27,198.00	4,079.70	3,593.00	0.00	0.00	0.00	34,870.70	0.00	34,870.70
WP 3	3,727.00	559.05	0.00	0.00	0.00	0.00	4,286.05	0.00	4,286.05
WP 4	256,350.00	38,452.50	0.00	110,000.00	0.00	0.00	404,802.50	0.00	404,802.50
WP 5	93,185.00	13,977.75	0.00	0.00	0.00	0.00	107,162.75	0.00	107,162.75
WP 6	1,491.00	223.65	0.00	0.00	0.00	0.00	1,714.65	0.00	1,714.65
WP 7	7,454.00	1,118.10	0.00	0.00	0.00	0.00	8,572.10	0.00	8,572.10
WP 8	0.00	0.00	0.00	0.00	0.00	0.00	0.00	0.00	0.00
WP 9	0.00	0.00	0.00	0.00	0.00	0.00	0.00	0.00	0.00
Total (€)	389,405.00	58,410.75	3,593.00	110,000.00	0.00	0.00	561,408.75	0.00	561,408.75
%of total budget	69.36%	10.40%	0.64%	19.59%	0.00%	0.00%	100.00%	0.00%	100.00%

Part C - Project description

UIA

C.1 Project relevance and innovativeness

C.1.1 Main challenge(s) to be addressed

 Air quality is not an issue limited to larger cities. Small and medium-sized cities, close to large urban conurbations, such as the (AVB), receive the direct impact of mobility and production models of large cities, without the resources for research, innovation and development that AQ management needs. In addition, Barcelona's mitigation measures might create unexpected problems of spatial misfit and resources for research, innovation and development that AQ management needs. In addition, Barcelona's mitigation measures might create unexpected problems of spatial misfit and resources for research, innovation size cities surrounding AVB.

 The territorial dimension of AQ policies makes necessary to built administrative tools for policy coordination not only with regional authorities, but also with other medium-sized cities that find measures might create unexpected problems of spatial misfit and resources for research, innovative taken by each city separately to address the issue, do not favor the needed cooperative solutions. In addition, it is highly inefficient multiplying plans, emission inventories, modeling tools, diffusion of AQ information or abatement costs mechanisms. Coordination not only will provide means at lower costs of time and money, but also will allow an accurate common AQ assessment with regards sources contribution and effectiveness of mitigation measures. Nowadays, there is no gareement about the contribution of local and supra-local sources, and therefore, no evidence of the effective solutions cities will have to adopt. Accommon approach, will exploit the benefits of spatial and cultural proximity with social and economic organizations and citizens, and will tackle pollution at the right territorial scope.

 The challenge was chosen because seventeen contiguous municipalities (with 293.366 population and 261,4 km2) have a common air quality problem, but not enough resources or common social aw

C.1.2 Proposed solution

Proposed solution	ARe NET methods and tools break administrative boundaries to make visible air pollution and keep updated information to better manage it. The innovative municipal bottom up approach will optimize resources by sharing public and private sector capacities and information that is nowadays scattered. This cooperation, adding up capabilities, will help shaping and implementing AQ policies effectively helping medium size cities to manage own competencies, enter into negotiations, align their policies and conclude agreements with authorities and citizens or economic activities from other levels or locations. AIRe NET co-designs measures and mobilizes participation using scientific knowledge and evidences to test the effectiveness of the different mitigation measures taken in this multi-level governance approach.
	The main activities are :
	1) Make territorially visible AQ in the 17 towns and cities (WP4)thanks to:
	a) AQ modelling using a combination of mesoscale and street scale models to estimate high-resolution emissions (A4.2 and A4.3) and assess the levels and origins of air pollution in the ARe net zone (A4.4) and efectiveness of air quality policies (A5.2) b) Monitoring and characterization of particles (A4.1),and innovative image analysis (A5.5) c) Avvider, common analysis of the contribution of different sources d) Maps and geographic information to publish
	2) Design in WP6-WP7 and test WP5 pilot
	a) mechanisms and IT-systems of multi-level governance (WP7;WP8.3):
	 i) To maintain updated emission inventories: (1) of mobile emissions (A5.5) (A5.4) (A7.3) (2) of industrial sources(A7.1) (A7.5)) (3) of vegetable waste burnings (A7.2, A7.5) with new rules and channels to manage the vegetable waste of agricultural sector(A6.5)
	 ii) management of local pollution abatement actions: (1) Co-designed in alliance with NGOs, universities and private sector (A6.1;A6.2;A6.3;A6.4) and other government levels (A6.5) (2) With a joint efficacy assessment of local pilot measures taken(WF5) to reduce private transport with the Air Pollution Abatement Marathon (A3.10)which includes: (a) Mobility plans for industrial areas in the AIRe DET municipalities (A7.2)(A6.1) (b) New collective or low carbon transport opportunities (A6.1, A6.3), (c) Subsidies to change and rationalize freight transport (A6.2) (d) New passenger intermodality boost(A6.3, A8.1) (e) New evidence of emissions from old vehicles (A7.3) (3) With new systems for multi-level coordination in AQ matters and in case of high pollution episodes (A7.4) with new IT Systems, road and street signs to inform(A 3.9, A 8.2, A8.3)
	b) Systematized Communication to boost coordination and participation of processes and results with different levels of access according to the different user profiles :scientific community, companies and local farmers (A7.2), citizens (A7.4), between cities and departments.

C.1.3 Innovativeness of the proposed solution



Innovativeness of the AIRe NET has a technological research innovation when testing a new low cost way to estimate pollution with landscape's images (A5.5) but the main project innovation is the multi-level governance approach impulsed by medium size urban authorities. The new bottom up approach to tackle AQ, inspired partially in some projects but mostly due to the SING's challenges, will proposed solution optimize knowledge and resources by sharing public and scientific capacities to co-design and disseminate the most effective local mitigation measures

> The Mobility Plan's in GR, MOLL or MON identified the weight of supramunicipal traffic flows trips but their municipal scope leaves out issues beyond municipal boundaries, AQ plan in GR (2011) had the same territorial limitation problem. The seventeen SMG municipalities in AIRe NET have (2016) set of actions to be taken individually but so far none of the municipalities has approved any, because they need to appoint any operation of the management of the ma

scenarios to make AQ territorially visible: The biomass burning only considers domestic sources. The project does not consider participatory bottom up approaches. LifePrepAir analyzes mainly traffic and domestic heating sources and does not analyze the coordination to update industry and agricultural sources inventories togeth authorities

The AWARP project has no modeling or common AQ assessment goals but gives evidences of lack of coordination in AQ policies between core urban areas and their surroundings. Some monitoring of the effectiveness of actions at each functional urban area is also foreseen and aims at promoting innovative preventive approaches by introducing new indicators (e.g. ultrafine particles, black carbon) and including air quality forecasting systems).

The OPERA project does not establish new mechanisms to keep updated inventories between local and regional authorities and it has not a high resolution modeling or a scientifical AQ ClairCityuses a citizens participatory approach without addressing the needed coordination among local authorities. The participation is not provided scientific graphic AQ information from a

territorial scope and do not embrace them in the co-design and implementation of pilot measures

The coordinated updating of traffic, industrial and agricultural source inventions and the common SMG's AQ assessment and modeling with the regional authority DTES and DIBA, make revolutionary steps towards "Government as a Platform" (GaaP), not only to develop technology and the building of technical components but also to embrace of a new organizational model, breaking administrative boundaries, with the potential to improve the way local and regional Government operates, helping resolve the binary political debate about centralized versus localized models

C.1.4 Potential obstacles and resistance

There has been an historical distrustful feeling among administrations, either between local authorities or with regional government departments, especially when they are headed by different political parties. On the other hand, local authorities and the private sector take opposite roles and they often see each other as enemies. This could lead to a lack of interest and Potential obstacles and effort of AVB. OS and SMG cities, to support AIRe NET .: Having scientific evidence concerning AQ impacts and on line information to spread it will be an important support to demostrate the need to legislate and implement measures potentially unpopular In relation to the collective civil, AIRe NET should be seen as an effort by the driving organs (from urban authorities to European financing mechanisms) to raise the level of commitment in the treatment of a serious problem that affects the public health, while the scientific community involved could boost applied R+D. The implementation of AIRe NET would have high interest in the technical layer of municipal management, proposing new work methods, adding up capacities such their operational and communicative competences. AIRe NET provides a superior maneuverability through a much more detailed knowledge of the reality, but individual reluctance to modify dynamics or work flows can emerge. Proper users training and tracking their degree of adaptation to new tasks, protocols and friendly user front-end's would be required to minimize such reticence

C.1.5 Integrated Approach

Integrated approach AIRe NET builds strong partnerships between three local innovative business, scientific community, civil society, industry and various levels of government. All contribute to cause air pollution and all can help to clean it up, adding up capacities at the right territorial scope. AIRe NET's scope overcomes economically and scientifically inefficient separate approaches, and takes advantage of cities proximity with social and economic organizations and citizens. In addition, Air Pollution Abatement Marathon. (APAM), will involve civil society, industry and schools to co-design local measures and reduce the discriminatory and injustice feelings that some social sectors have when measure are taken by the top-down'method. The AQ assessment will boost and balance social awareness on the contribution of local and supra-local sources and give common evidence to agree on measures effectiveness in the seventeen municipalities. The source contribution will help to discuss with AWB the coordination to address the effects AWB's mitigation measures have on the SMG. The multi-level government dimension will develop IT systems with DTES and DIBA to update AQ graphic information and industrial, agricultural and traffic inventories, with new sharing of resources horizontally (between the seventeen municipalities thanks to province and regional government) and vertically (with regional government and scientific community) reducing the present scattered information and responsibilities.

C.1.6 Link to ERDF thematic objectives and investment priorities

Link to ERDF Thematic Objectives and Investment Priorities	OT1/IP.1.a and OT1/IP.1.b: AIRe NET develops links and synergies between enterprises, research and development centres and the higher education sector with recognized excellence in the R&I, such as BSC or inLAB, in order to reify integrated solutions.
	OT2/IP.2.a, OT2/IP.2.b and OT2/IP.2.c: DTES and DIBA ensure the scalar character of the initiative and newer and/or better products related with ICT and e-governance will be demanded.
	OT3/IP.3.d: Innovative local business contributions (BUP, CTRL4 & TH) with new service development will promote business investment and local operative success.
	OT4/IP.4.e: The new shared mobility information will boost better connectivity with collective transport to schools, the industrial areas and the rest of the citizens that will collaborate in the Air Pollution Abatement Marathon
	OT5/IP.A Air pollution from fuel combustion is a climate change contributor, and the project aims directly to its mitigation.
	OT6/IP.6.e and OT6/IP.6.f. AIRe NET's main objective to reduce air pollution promoting innovative technologies to improve environmental protection and resource efficiency.
	OT7/IP.7.b and OT7/IP.7.c: measures for improving intermodal mobility are present in different layers of the project.
	OT11/IP.11: as a summary, AIRe NET has will help to start channels for an e-governance network that will enhance institutional capacity of public authorities in AQ policies.

C.2 Project context and local partnership

C.2.1 Link with other local/regional/national strategies and policies (incl. smart specialisation strategies)

Link with other National strategies on AQ action plans (in accordance with Directive 2008/50/EC and Clean Air for EU) are approved in Spain. Plan Aire 2017-2019 and Catalonia (AQAP, 2014) for the National strategies of Ad action plans (in AAB and begins) in the AVB and eight in AIRs NET, given their PMI0 and NO2 exceedances. An institutional agreement was signed (2017) with different administrations involved arcular a trade exceedances. Together to cut traffic pollution by 30% in fifteen years, to reach VHO recommended levels. Among the measures agreed, restrictions will apply for the most polluting vehicles. Since last year, whenever the an air pollution episode is declared, Barcelona city restricts the access of vehicles so far, but there is still no agreement with the rest of institutions who signed the agreement local/regional/national strategies and policies over their jurisdiction. There have been approved individual municipal plans for AQ in Barcelona (2015-2018), Sabadell, Terrassa, Badalona, S.Coloma and GR. GR's AQ plan (2011) showed clear evidence that AQ policies require supramunicipal coordination and impulsed a plan (2016) with the SMG's cities. The plan leaves to each city, the choice to approve measures separately, which difficults to coordinate actions The Strategy (RIS3CAT) defines the framework for Catalan Government to R&I and the smartCAT strategy aims for make Catalonia an international smart region benchmark, encouraging innovation in public services

C.2.2 Synergies with other projects and initiatives





Synergies with other projects and initiatives Some of the AIRe NET partners are members of Fairmode (Forum for Air Quality Modeling in Europe). Due to the main role that modeling procedures will have to improve territorial measurements (WP4), it is expected high level of cooperation for mutual enrichment and knowledge transfer. In addition, synergies are warranted in this field for standardization and homogenization of the models produced.

LifePrepAir, The AWAIR project and ClairCityare will be strongly taken into account, settling an AQ Experts Committee (AQEC) to collect their feedback and experiences, and build upon them. Finished projects contributions, such as the OPERA project, will be studied to get the lessons learned.

UIA awarded projects will be also taken as a guideline. TMaas in the city of Ghent and SASMob in Szeged, are closely related with WP6 and WP7. Those projects are seen as both, technological and conceptual achievements regarding mobility, so coordination with their Urban Authorities will be necessary to get their contributions and assessment.

C.2.3 Involvement of wider stakeholders in project design

Involvement of wider stakeholders in project design Since the first meeting in 2014 the 17 municipalities part of the SMG (Supra Municipal Group) had identified 67 actions to improve AQ. In the initial phase (January 2018) some of the delivery partners (BSC, In Lab, CSIC, DTES) and the SMG were convened in a preliminary "call for needs" meeting. There were established some guidelines to prioritize the 67 actions and after a month, the municipalities and scientific partners gave their feedback. The AIRe Net design fit them all across its transversal scope. UIAofficers stronglyrecommended do not apply the 17 municipalities. Then the convenience of either joining the Consell Comarcal as Urban Authority, DTES or DIBAto coordinate the rest of the municipalities in the wider group of stakeholders was discussed, with the three of them. Finally, the long experience in municipal working groups, their plataform GIA as starting point for a shared updated industrial inventory and the high interest showed by DIBAIed to the final partnership definition.

Other civil collectives were involved. Mobility matters were proposed by Granollers Pedala A6.1, tackling freight transport A6.2 and sustainable mobility A6.3, and an important package of measures were proposed by ASOCPARC (affected by circulatory restrictions platform). Mobility measures were proposed by different schools with in the awarded robotics program, VallesBot A6.1, two different meetings were held with industry firms (APC Europe, Benckiser, Ferimet...) who showed interest in mobility coordination measures A6.1, and gave total support to the project.

ISL Global, proposed the inclusion in AIRe NET of A4.5 Health Impact assessment of AQ in the AIRe NET zone. Techinicians in charge of SmartCAT in Catalonia will gave MJA in AIRe NET advice on how to transcend the 'smart city' concept, including and coordinating local and supralocal initiatives, and how much could cost to develop the exiting IT sofwares (such as SENTILO) to share information.

C.2.4 Involvement of wider stakeholders in project implementation

 Involvement of wider stakeholders in project implementation
 Most of the actors mentioned in the section above will be involved in several phases of ARe NET implementation:

 SMS: 14 municipalities, under DIBA coordination, will work to continually quantify and share local activities identified as emitting hot spots. share data to have updated traffic, industry and agriculture emission inventories. develop work procedures focused on inventories actualization. implant those pilot measures locally pointed in the project design, especially those ones related with episodes mitigation (driven by DTES). participate in the APA Marathon and promoting intermodal platforms. GP will actively promote bicycle mobility and measures to boost safety parking boxes installation in strategic locations that ensure intermodal exchange. Freight transport will also be tackled. Asociació habitats will provide assessment for conditioning specific nearly-river points, connecting train stations and industrial areas of AIRe NET. ISL Global: Data collection procedure for both air pollution and population health data (collected by health centers in the area) that will help AIRe NET zone to provide more foundation for epidemiological research, hereinafter, with regard to the exposure of contaminants and its human response.

 Other wider group of stakeholders that will be part of the wider group of stakeholders in AIRe NETs implementation: ASIN (Industrial Associacions in the AIRe NET zone) recruiting companies participation in the APA Marathon and incentivizing collective transport methods. SCT (Servei Català de Trànsit) adding real time data at the traffic monitoring models. ANB (Metropolitan Area of Barcelona) and AEU (Agència d'Ecologia Urbana) setting key issues in the local emission effects discussion and the measures to be applied in ZQA1 and ZQA2. CS (Csona County) building discussions about emission contribution and analizing re

C.3 Project objectives, results and outputs

C.3.1 Overall objectives and expected results (changes in the local situation)

PROJECT main objective(s)	AIRe NET main objectives are: 1- Add up multi-level governance resources to get : a. more accurate characterization of AQ and source appointment b. shared information to keep emission inventories (industry, agriculture, domestic and, traffic sources) and AQ monitoring updated for the AIRe NET zone c. efficient coordination among local an regional AQ policies and abatement measures 2- Make visible AQ with modeling and disseminate results throughout the AIRe NET municipalities, to spread the knowledge and responsibilities on the dimension of the problems, included the health conseqüences, and the solutions. 3- Co-design with social and economic sectors local abatement measures, and report on their efficacy reducing local pollution levels 4- Development of pilot networking decision support system to resolve data fragmentation and easy the coordination of AQ management in the AIRe NET zone
PROJECT main result(s)	If the project is successful:
	1- AIRe NET will have developed and tried new IT systems to reach a multi-level governance coordination. Thanks to this, the urban authorities will have a common scientifically formulated AQ source appointment, that does not focus in one municipality but gives facts, maps images and figures of the emissions and pollution in the whole AIRe NET zone. In addition, the effect of inter-provincial migration on air between AVB and OS (ZQA6) will be explained.
	2- Thanks to AIRe NET, different multi-level governance resources will have been added up, UA will be able to share information that was scattered before about industrial activities, about traffic flows , agricultural biowaste burning, and domestic sources of air pollution. This sharing should not end with the project. Therefore, the settlement a new decision support system for AQ management will be settle, and no more individual studies will be needed to update information and to know opportunities of collective transport in the AIRe NET zone.
	3- The maps and reports will give clear information to the SMG, the citizens and authorities to sense the dimension of the problem and the need to change habits in many ways. With a bottom up approach the social and economic sectors will be informed and asked to find common solutions to reduce air pollution. This will lead to concrete local abatement measures socially co designed, that will be tested during the pilot implementation of them. Then, again the common scientific evidence will show the impact that those measures have in the local AQ. On one hand, with simulation methods to scale up the pilot measures and on the other hand, with real information on levels of pollution and traffic flows that will help calibrate modelling scenarios.

In summary, AIRe NET's methods and tools will break administrative boundaries to make visible air pollution and keep updated information to better manage it.

C.3.2 Outputs



Work package	Output Number	Project output	Target value of project expected output(s)
	O4.1.1	State-of-the-art characterization of air quality and source apportionment in the region	1
	O4.1.2	Involvement of citizens in science and in urban challenges	500
	O4.2.1	Traffic simulation model	1
	O4.2.2	Traffic Simulation Results	1
WP.4 The contribution of all emission sectors in the air citizens breathe: modelling and measuring	O4.3.1	O4.3.1 Web-based emission data warehouse	
modeling and modelaning	O 4.4.1	Modelled air quality maps for the AIRe Net zone	1
	O4.4.2	Source apportionment database	1
	O4.5.1	Estimate report on health and economic benefits	1
	O4.5.2	Instructions and new mechanisms to collect data by health centers	1
	O 5.1.1	Means available to manage the implementation of local	9
WP.5 Definition and efficacy assessments of the measures	O 5.1.2	Implementation of the air pollution abatement strategies	9
implemented: by regional authority, by Barcelona metropolitan area, by the networking of AIR-e NET	O 5.2.1	Efficacy of implementation of external air quality policies on reducing NO2, O3 and PMIevels	1
C .	O 5.3.1	State-of-the-art experimental evaluation of effectiveness of tested measures	1
	O 6.1.1	Agreement on local pilot abatement	3
	O 6.2.1	Approved measures to be taken in A.5.1 about urban freight transport to test pilot abatement	3
WP.6 Participative co- design with wider group of stakeholders of pollution abatement actions	O 6.3.1	Information of APAM and promotion of passenger intermodality in the AIRe NET zone	9
(Granollers, Mollet, Montornès)	O 6.4.1	Instructions and procedures to stop burning of vegetable agricultural	1
	O 6.5.1	Agreement on measures	3
	O7.1.1	Industrial emissions inventory platform	5
	O7.2.1	Agricultural emissions inventory platform	4
WP.7 Development of networking decision support system for AQ	07.2.2	Inventory of domestic biomass burning sources	1
management: new tools and methods to resolve data fragmentation	O 7.3.1	Agreement on coordination procedures to keep updated traffic flows data	5
	O 7.4.1	New web to exchange information and opportunity to collective transport and car sharing	1
	O 7.5.1	Local, regional, and national coordination tools and agreements to manage abatement measures	20
	18.1	Investment 1. Bicycle cages to boost and survey intermodal transportation	1
	18.2	Investment 2. LED screens to keep citizens informed	1
	18.3	Investment 3. Development of IT Systems	1
WP.8 Investment	18.4	Investment 4. Equipment for the Air Pollution Abatement Marathon	1
	18.5	Investment 5. Ceilometer	1
	18.6	Investment 6. Equipment to monitor AQ and evaluate efficiency of measures (for A4.1 and A5.3)	1

C.3.3 Measurement of results



Measurement of results	1- AIRe NET's out put indicators (the products that result from activities) will have a binary answer in the major out puts expected: a. developed and tried new multi-level governance IT systems b. common scientifically made AQ source apportinment, c. characterization of AQ and source apportionment, d. traffic simulation model, e. web-based emission data warehouse, f. report on health and economic impact of AQ,and many more.
	2- ARe NET's key indicator performance will measure in different time periods (target value): a. No of citizens involved in AQ measurements (500) b. No of estimate citizens taking part of Air Pollution Abatement Marathon (4.000) c. No of citizens officially registered to take part of the APAM (1000) d. Efficacy of implementation of air quality policies on reducing NO2, O3 and PMIevels i. NO2: (10%) ii. PM10: (7-10%) iii. BC: (20%) e. Noise reduction in the three main streets of each UA(5%) f. No of local pilot abatement measures approved in each city (10) and for each type of source (1) o. No of stakeholders in the workshops of APAM
	h. No of freight transport measures taken to test pilot abatemen i. Increase in the number of passangers using public transport in the APAM j. No of users of the bicycle cages installed k. No of measures taken from the wider group of stakeholders I. No of priorities listed through suveys on collective transport m. No of surveys collected on the proposal of new low emission zones n. No of surveys collected on the intermodality transport o. No of surveys collected from schools p. No of surveys collected from sports facilities q. No of surveys collected from sports facilities q. No of surveys collected from UAs staff r. No of surveys collected from UAs staff r. No of six reduced in the streets and roads of the ARE NET zone s. No of six of the web systems developed with open data t. No of visits of the web systems developed on Mobility(1000)
	u. No of users of the IT systems developed for industry (30) Number of users and visits to the virtual community of AIRe NET

C.3.4 Methodology for monitoring and measurement of outputs and results

Methodology for monitoring and measurement of ouputs and results	There will be permanent AQ monitoring at 5 stations (2 traffic, 2 urban background and 1 regional background in the AIRe NET zone) during three years and several short-term campaigns with high spatial resolution. Reference, scientific and low cost instrumentation for the monitoring of PMx, NOx, black carbon, SO2, ozone and VOCs will be used favouring also the participation of citizens in scienc. Source appointment before, during and after the implementation of strategies will be carried out by means of full chemical characterization of PMs amples and application of receptor modelling for source apportionment. A research innovation will be testing a possible new low cost way to estimate pollution with landscape's images. So far "remote sensing" professionals have used satellite images and quantitative aerosol optical depth data, but nobody has used ground images of smog clouds from a conventional camera.	
	From CRTL 's image analysis sensors and traffic counting road bands, in addition to several remote sensing studies to calibrate car emission factors and simulation modelling, traffic changes will be measured before and after the measures have been taken.	
	The users of the new IT systems are easily tracked as the visitors to different web sites. Furthermore, there will be a register of all professionals and citizens who will take part of the APAM and registers "in person" for meetings and workshops. In addition, there are planned several surveys in the street dose to the bike cage parkings, in schools, in meetings, in sports faciliteisand other events organised in each UA territory.	

BUP will register all the needs of commuters to industrial areas and school families and a very accurate information of changes to collective transport use will be registered.

C.3.5 Target groups

Target Groups	1-The main target groups are the own partners in the project The three UA GR, MOLL and MON with a population all together of 128.388 inhabitants DIBA(311municipalites that have 5.543.000 inhabitants with 2.300.000 without AVB, the Metropolitan area of Barcelona) DTES (Regional Government) The scientific community; CSIC, UPC, BSC And three innovative and young business CTRL, TH and BUP
	2-The main local authorities (apart form the AIRe NET participants) represent 164.290inhabitants 8105 Llagosta, La 13.612 8115 Martonelles 4.927 8135 Montmeló 8.830 8159 Parets del Vallès 18.492 8209 Sant Fost de Campsentelles 8.441 8108 Lliçà de Vall 6.394 8108 Lliçà de Vall 6.394 8101 Roca del Vallès, La 10.333
	8041 Canovelles 16.090 8086 Franqueses del Vallès, Les 19.023 8070 Lliçá d'Amunt 14.584 8902 Vilanova del Vallès 5.062 8033 Caldes de Montbui 17.271 8198 Sant Antoni de Vilamajor 5.699 8088 Garriga, La 15.472 3-Economic activities 1.000 activities in the AIRE NET zone 4-Local Famers 1.00
	4-Cucal Failliets 100 5-Scientific community 6-Citizens of the SMG municipalities 290.000 7-Local NGOs 15 8-Freight transport delivers 100 Different administrations and governance levels (municipal, regional, state and European) as well as other European projects related and technicians of the UIA

C.4 Project Project scaling up and transferability

C.4.1 Scaling up of the project



Scaling up of the project

The decision support system for AIRe NET zone means a pilot experience that could easily be scale up, to share information and add up local capacities.

The fact that it does not exist nowadays the connection among different administration data on stationary and mobile sources, and the IT systems developed build on the old ones owned by the different government levels of administration, makes highly feasible that they will go on and develop this pilot case in AIR e NET with the rest of local authorities in the province (DIBA) or the regions (DTES). Actually, both PP have expressed the plan to scale up the experience if it works, once the project finishes, because the marginal cost will be much lower than it is now.

The AIRe NET's experience sharing local resources to add up capacities and reduce inefficiency is a very inspiring project to those medium size cities close to large urban conurbations from which they receive the direct impact of mobility and production models without the resources for research, innovation and development that AQ management needs. To start a new coordinated way to model AQ and air pollution source appointment will not only benefit the accuracy of the results but will also reduce the individual costs to get it.

C.4.2 Transferability of the project: evidence of demand for your project in other cities

The monitoring of stationary and mobile source emissions and the monitoring of AQ traditionally have been collected individually by regional government, local governments and private sectors. Traditional isolated approaches taken by each city separately to address the issue, do not favor the needed cooperative solutions. In addition, it is highly inefficient multiplying plans, emission inventories, modeling tools, diffusion of AQ information or abatement costs mechanisms. Transferability of the project: evidence of demand for your project in other cities

> The territorial dimension of AQ policies makes necessary to build administrative tools for policy coordination not only with regional authorities, but also with other medium-sized cities that form a single urban continuum

At the different levels of governance becomes evident that computer application with web technologies facilitate local authorities adminsitrative procedures and gives the opportunity to share data than before had a high human cost. New common registers of traffic, industrial, domestic and agricultural will help to coordinate AQ management

Scientific based communication, such as in AIRe NET, can give evidence to different social sectors and local authorities that do not recognize their influence in the air we breather.

To ensure that practitioners and decision makers at all levels have access to lessons learnt on all aspects of the AIRe NET project, the experience will be shared in the networking iniciative URBACT

C.5 References

C.5.1 References of the project

References

Life-AIRUSE addresses only the deterioration of AQ due to ambient air particulate matter (PM) in Southern Europe and prioritize the sources to point out cost-effective air pollution mitigation

strategies. But the aims for the implementation is by the National and Regional authorities. LifePrepAir is a networking structure in Italian northern Region that involves the environmental agencies of the Po Valley and of the eastern border regions and Northern Adriatic basin. The AWAIR project aims at improving the environmental management capacity in central Europe through the promotion and adoption of agreed measures and strategies. The OPERAproject developed a methodology and a tool, RIAT+, that functions as a Decisional Support System (DSS) for regional authorities in designing and assessing efficient air quality action plans

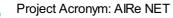
CalarCity is an innovative project with a quantification toolkit that simulate the public engagement necessary to allow citizens to define a range of future city scenarios for reducing their emissions. ClairCity will source apportion current emissions/concentrations and carbon emissions not only by technology but by citizens' activities, behavior and practices Alke NET delivery partners are part of, Forum for air quality modelling in Europe. The Forum for Air quality Modelling (FAIRODE) is a joint response action of the European Environment Agency (EEA) and the European Commission Joint Research Centre (JRC). Its aim is to bring together air quality modellers and users in order to promote and support the harmonised use of models.

For the innovative benchmarking of A5.5 to explain that several "remote sensing" professionals have used satellite images and quantitative aerosol optical depth data from the Moderate Resolution Imaging Spectroradiometer, but nobody has used ground images of smog clouds from a conventional camera. The the latest and closest research done in geosciences and remote sensing is one funded by China University of Geosciences



Part D - Work plan

WP Nr.	Title	Work package type	Start date	End date
1	Preparation	Preparation	12/2017	10/2018
2	Project Management	Project Management	11/2018	10/2021
3	Communication	Communication	11/2018	10/2021
4	The contribution of all emission sectors in the air citizens breathe: modelling and measuring	Implementation	11/2018	10/2021
5	Definition and efficacy assessments of the measures implemented: by regional authority, by Barcelona metropolitan area, by the networking of AIR-e NET	Implementation	11/2018	10/2021
6	Participative co- design with wider group of stakeholders of pollution abatement actions (Granollers, Mollet, Montomès)	Implementation	11/2018	01/2021
7	Development of networking decision support system for AQ management: new tools and methods to resolve data fragmentation	Implementation	11/2018	10/2021
8	Investment	Investment	11/2018	10/2021
9	Closure and knowledge transfer	Closure	11/2021	10/2022





Number	WP Title	Start Date	End Date	WP budget
1	Project preparation	15/12/2017	31/10/2018	20,000.00
Partners' involvement				
WP responsible partner	Granollers city council - GR			
Summary				

Preparation and submission of the application form

Work Package Budget

Partner name	Staff cost (€)	Office and administration (€)	Travel and accommodation (€)	External expertise and services (€)	Equipment (€)	Infrastructure and construction works (€)	Sub-Total (€)	Revenues (€)	Total (€)
Granollers city council - GR	0.00	0.00	0.00	20,000.00	0.00	0.00	0.00	0.00	20,000.00



Work Plan Per Work Packages - WorkPackage 2 (Project Management Work Package)

Title	roject management			
Start Date	01/11/2018			
End Date	31/10/2021			
Budget	550,658.90			

Partners Involvement

Responsible Partner	PP 1 - Granollers city council - GR
Involved Partners	PP1 - Granollers citycouncil - GR PP2 - Mollet del Vallès City Council - MOLL PP3 - Montornes del Valles town council - DIBA PP4 - Barcelona Provincial Council - DIBA PP5 - THIGIS SERVEIS AMBIENTALS, S.L TH PP6 - Barcelona Supercomputing Center - BSC PP7 - CSIC (Spanish National Research Council) PP8 - Government of Catalonia PP9 - BUSUP TECHNOLOGIES SL PP10 - CTRL4 ENVIRO, S.L CTRL4 PP11 - UNIVERSITAT POLITECNICA DE CATALUNYA- INLUPC
Summary	GR will lead AIRe NET and is in charge of the project management eventhough, the scope of the urban authorities (associatied and wider group of delivery partners) and the competences and responsibility of some of the PP in AIRe NET (DTES, representing the Governement of Catalonia, for instance because has the main competence in AQ policies, industrial emissions, traffic and agriculture in the region), have made necessary to design a distinct project management than the usual. The internal coordination of the project will be carried by DIBA and GR concerning the communication decision-making within the partnership and the governance of the project. DIBA will coordinate the associated authorities and delivery partners and the wider group of stakeholders within the SMC, helped in some aspects by the main delivery partner in the project. Regular meetings, at least every three months of the SMG with PP and wider group of stakeholders will allow both, physical and virtual cooperative work environments. GR has delegated to the delivery partner TH the management of the day to day management linked to the coordination among PP of financial and administrative documents for accounting expenditure and reporting on the activities implemented. There will be developed collaborative tools and project management systems. Aside from all the partners involved, an AQ Experts Committee (AQEC) will be created with experts from other European projects that have similarities to AIRe Net.

Activities and Deliverables

Activity number	Activity title	Activity description and partners involved	Start date	End date
-----------------	----------------	--	------------	----------



A2.1	Definition of structure, responsibilities and procedures		Co-creation of the project management plan through collaborative tools that will allow to facilitate communication and coordination, besides of the control and monitoring of the project between all parties: Meetings and working tables with the different partners. Design and implementation of collaborative management systems (Kanban I Gannt model). Collaborative platforms for the exchange of information. This process will be led by Thigis Serveis Ambientals in coordination with the urban authority, and all the agents will be involved.	Start date 01/11/2018	End date 31/12/2018
	Deliverable number		Deliverable and partners involved	Target value	Delivery date
		Title	Collaborative project management tools.		
	D 2.1.1	Description	Joint work tables. Collaborative project management tools, Kanban and Gannt model. Collaborative platforms for the exchange of information.	Target value	Delivery date 31/12/2018



A2.2	Coordination of the project TH		The PC (TH) will: ensure technical, financial and risk management as well as dissemination; act as intermediary between partners and the UIAPermanent Secretariat (PS). Coordination of the project includes: ensuring timely provision and quality of Deliverables; Managing the EC contribution and ensuring audit trails; Preparing andreporting on the PS meetings; maintaining the Grant and the Consortium Agreement	Start date 01/11/2018	End date 31/10/2021
	Deliverable number	Deliverable and partners involved		Target value	Delivery date
		Title	Partnership agreement	Target value	Delivery date
	D 2.2.1	Description	Full Consortium Agreement will be prepared by the Project coordinator and agreed and signed by all participants before the entering into force of the Grant Agreement	1	30/11/2018



A2.3	Reporting to the U Permanent Secret		The Project coordinator will be responsible for the production and timely submission of all reports required by the PS including regular technical and financial reports. All participants will be provided with documents and financial templates to ensure that information is submitted to the project secretariat in a standardised format. The Project coordinator will establish internal quality control on all deliverables. Partners: UA(leader) and all Partners.	Start date 01/01/2019	End date 31/10/2021
	Deliverable number		Deliverable and partners involved	Target value	Delivery date
		Title	Financial and progress report	Target value	Delivery date
	D 2.3.1	Description	Every six months a progress report including financial and technical issues will be prepared (04/2019 10/2019 04/2020 10/2020 04/2021 10/2021).	6	31/10/2021
		Title	Final report		Differentiate
	D 2.3.2	Description	Final report where it will be concluded the results achieved and the transferability, replicability and durability of the project.	Target value	Delivery date 31/10/2021



	Communication within the		Coordination procedures and responsibilities by DIBA within the SMG among PP and stakeholders Strategic meetings and conference calls will be planned to ensure that the established protocol is being followed and to provide advice and troubleshoot when necessary. Definition of coordination mechanisms to ensure the effectiveness of the engagement of the wider group in the project	Start date	End date
A2.4	partnership		implementation. DIBA will be in charge with the support of Thigis Serveis Ambientals and the other PP	01/01/2019	31/10/202
	Deliverable number		Deliverable and partners involved	Target value	Delivery date
		Title	Follow-up meetings	Target value	Delivery date
	D 2.4.1	Description	Follow-up meetings and coordination at different levels with the PP and stakeholders.	10	31/10/2021
		Title	Available coordination tools	Target value	Delivery date
	D 2.4.2	Description	Available coordination tools to communication and information update	3	31/10/2021
		Title	Coordination tools	Target value	Delivery date
	D 2.4.3	Description	Coordination tools approved and used by all partners and wider group of stakeholders.	25	31/05/2021



	Auditing		Verification of the management effectiveness and the internal control systems of the project implementation and funds expenses. Compliance with the programmed guidelines and legal regulations, actions specified in the description as well as with the works schedule and costs, the degree of fulfillment of the goals in terms of work and direct and indirect costs. Assessment of the accounting system accuracy and financial statements. Documentation and verification of costs in the context of their eligibility.	Start date	End date
A2.5			01/11/2018	31/10/202	
	Deliverable number		Deliverable and partners involved	Target value	Delivery date
		Title	Audit report of risk and quality management.	Target value	Delivery date
	D 2.5.1	Description	Audit report of risk and quality management.	3	30/04/2021
		Title	Creation of the AQ Experts Committee (AQEC) group.	Target value	Delivery date
	D 2.5.2	Description	Creation of the AQ Experts Committee (AQEC) group.	1	31/05/2019
		Title	Meetings of the AQ Experts Committee (AQEC)	Target value	Delivery date
	D 2.5.3	Description	Meetings of the AQ Experts Committee (AQEC)	3	31/05/2019



A2.6	Capitalisation		Capturing the knowledge produced by the project and drawing lessons on an ongoing basis. Involvement of UIA experts during the project implementation. Participation in the activities of the Urban Development Network (UDN). Participation in national/international conferences to share good	Start date 01/11/2018	End date 31/10/2021
			practice and lessons learnt on ongoing basis.		
	Deliverable number		Deliverable and partners involved	Target value	Delivery date
		Title	Thematic deliverables	Target value	Delivery date
	D 2.6.1	Description	Thematic deliverables produced by UIA Experts on ongoing basis.	11	31/10/2021
		Title	Other deliverables related to capitalization activities.	Target value	Delivery date
	D 2.6.2	Description	Other deliverables related to capitalization activities.	4	31/10/2021
		Title	Participation in national/international conferences	Target value	Delivery date
	D 2.6.3	Description	Participation in national/international conferences	10	31/10/2021



PP1 - Granollers city council - GR	Staff costs	Office and administration	Travel and accommodation	External expertise and services	Equipment	Sub-total	Revenues	Total
Description	Management and coordination of the project by 0.5 part time project assistant for the organization of all project events and meetings.	N/A	Team buildings meeting Partners meetings					
Amount (€)	32,000	4,800.00	6,500	0	0	43,300.00	0	43,300.00
PP2 - Mollet del Vallès City Council - MOLL	Staff costs	Office and administration	Travel and accommodation	External expertise and services	Equipment	Sub-total	Revenues	Total
Description	Hours of staff dedicated to this WP.	N/A	Team buildings meeting Partners meetings					
Amount (€)	21,162	3,174.30	6,500	0	0	30,836.30	0	30,836.30

PP3 - Montornes del Valles town council - MON	Staff costs	Office and administration	Travel and accommodation	External expertise and services	Equipment	Sub-total	Revenues	Total
Description	Hours of staff dedicated to this WP.	N/A	Team buildings meeting Partners meetings					
Amount (€)	9,813	1,471.95	2,000	0	0	13,284.95	0	13,284.95

PP4 - Barcelona Provincial Council - DIBA	Staff costs	Office and administration	Travel and accommodation	External expertise and services	Equipment	Sub-total	Revenues	Total
Description	Hours of staff dedicated to this WP.	N/A	Team buildings meeting Partners meetings	Communication plan within the partnership. Steering group, coordination procedures and responsabilities. There will be a "experts" steering comitee with representatives of european projects related.				
Amount (€)	74,270	11,140.50	1,030	23,850	0	110,290.50	0	110,290.50

PP5 - THIGIS SERVEIS AMBIENTALS, S.L TH	Staff costs	Office and administration	Travel and accommodation	External expertise and services	Equipment	Sub-total	Revenues	Total
Description	Hours of staff dedicated to this WP. It will assign a full time person that will work along with the urban authority, as well as a half-time other person.	N/A	Team buildings meeting Partners meetings					
Amount (€)	134,266	20,139.90	4,000	0	0	158,405.90	0	158,405.90



PP6 - Barcelona Supercomputing Center - BSC	Staff costs	Office and administration	Travel and accommodation	External expertise and services	Equipment	Sub-total	Revenues	Total
Description	Hours of staff dedicated to this WP.	N/A	Team buildings meeting Partners meetings					
Amount (€)	23,444	3,516.60	3,000	0	0	29,960.60	0	29,960.60

PP7 - CSIC (Spanish National Research Council)	Staff costs	Office and administration	Travel and accommodation	External expertise and services	Equipment	Sub-total	Revenues	Total
Description	Hours of staff dedicated to this WP.	N/A	Team buildings meeting Partners meetings	Development of web based scientific communication with universities and other projects related 1000 eur x year to update information and collect proposals and feedback				
Amount (€)	26,182	3,927.30	300	3,023	0	33,432.30	0	33,432.30

PP8 - Government of Catalonia	Staff costs	Office and administration	Travel and accommodation	External expertise and services	Equipment	Sub-total	Revenues	Total
Description	Hours of staff dedicated to this WP.	N/A	Team buildings meeting Partners meetings					
Amount (€)	54,719	8,207.85	2,300	0	0	65,226.85	0	65,226.85

PP9 - BUSUP TECHNOLOGIES SL	Staff costs	Office and administration	Travel and accommodation	External expertise and services	Equipment	Sub-total	Revenues	Total
Description	Hours of staff dedicated to this WP.	N/A	Team buildings meeting Partners meetings					
Amount (€)	9,749	1,462.35	2,125	0	0	13,336.35	0	13,336.35

PP10 - CTRL4 ENVIRO, S.L CTRL4	Staff costs	Office and administration	Travel and accommodation	External expertise and services	Equipment	Sub-total	Revenues	Total
Description	Hours of staff dedicated to this WP.	N/A	Team buildings meeting Partners meetings					
Amount (€)	13,143	1,971.45	2,600	0	0	17,714.45	0	17,714.45

PP11 - UNIVERSITAT POLITECNICA DE CATALUNYA - InLUPC	Staff costs	Office and administration	Travel and accommodation	External expertise and services	Equipment	Sub-total	Revenues	Total
Description	Hours of staff dedicated to this WP.	N/A	Team buildings meeting Partners meetings					
Amount (€)	27,198	4,079.70	3,593	0	0	34,870.70	0	34,870.70
Total (€)	425,946.00	63,891.90	33,948.00	26,873.00	0.00	550,658.90	0.00	550,658.90



	Indicative budget breakdown per year							
Year	2018	2019	2020	2021	Total			
Amount (%)	5 %	40 %	30 %	25 %	100.00 %			
Budget (€)	27,532.94	220,263.56	165,197.67	137,664.72	550,658.90			



Work Plan Per Work Packages - WorkPackage 3 (Communication Work Package)

Title	Communication
Start Date	01/11/2018
End Date	31/10/2021
Budget	371,689.50

Partners Involvement		
Responsible Partner	PP 4 - Barcelona Provincial Council - DIBA	
Involved Partners	PP1 - Granollers city council - GR PP2 - Mollet del Vallès City Council - MOLL PP3 - Montornes del Valles town council - MON PP4 - Barcelona Provincial Council - DIBA PP5 - THIGIS SERVEIS AMBIENTALS, S.L TH PP6 - Barcelona Supercomputing Center - BSC PP7 - CSIC (Spanish National Research Council) PP8 - Gowerment of Catalonia PP9 - BUSUP TECHNOLOGIES SL PP10 - CTRL4 ENVIRO, S.L CTRL4 PP11 - UNIVERSITAT POLITECNICA DE CATALUNYA- InLUPC	
Summary	The main aim of this package is the definition of the dissemination strategy in AIRe NETbetween partners and with the wider group messages for the workshops held in A6.1 and A6.2 are established. There will be an starting and a clousure event (DIBA) with all PP and the wider stakeholder groups, for bringing together the local part PS staff. Chler urban authorities in Barcelona will be invited. A virtual community among PP will be developed and boost from DIBA This work packages includes the communication of the project actions and results. This must be done from the beginning until the The communication officer (DIBA) will approve different target group, to establish the right support and content of deliverables: local social and health sectors, farmers, schools, economic activities, citizens and other levels of government. Communication protocols created to manage them. APAM(TH) communication support will be designed in this work package in accordance with the rest of the communication strategy participation. Two exhibitions (DIBA) will give support in events and meetings planned through the project. There will be reports to keep up dates the evolution of the project to disseminate AIRe Net	rtnership, local politicians, elected members and the project's closure authorities, mobility and environment technicians, will be established and new digital channels will be
Communication objective	Communication activities enable effective information flow among partners. Each partner will appoint a member responsible for cor personalise contact with WP3 leader and help develop communication networks with and amongst local communities. Good interm	al communication will

	contribute to successful completion of the project (on time and on budget). Successful external communication will lead to more extensive adoption of the solutions.
Target groups	Where possible, please also indicate the expected number of target groups you aim to reach. Aire NET's PP-11 Local SMG authorities 17 Economic activities 1.000 Scientific community Citizens of the SMG municipalities 290.000 Local NGOs 15 Freight transport delivers 100 Different administrations and governance levels (municipal, regional, state and European) as well as other European projects related and technicians of the UIA

Activities and Deliverables

Activity number Activity title Activity description and partners involved Start date End date		Activity number	Activity title	Activity description and partners involved	Start date	End date
---	--	-----------------	----------------	--	------------	----------



A3.1	Start up activities		Partners meeting with wider group of stakeholders for an initial Start-up activity of AIRe NET The aim is to make the coordination and the involvement of these actors (scientific, business, agricultural community) visible to the citizenship to bring the project closer to them.	Start date 01/11/2018	End date 31/12/2018
	Deliverable number		Deliverable and partners involved	Target value	Delivery date
		Title	Start up activity to bring together partnership, politicians, elected members and the PS staff	Target value	Delivery date
	D 3.1.1	Description	Start up activity to bring together local partnership, local politicians, elected members and the PS staff (DIBA)	1 1	31/12/2018
	D 3.1.2	Title	Initial document with the basic information of the project with the work plan for all partners (Th)	Target value	Delivery date
		Description	Initial document with the basic information of the project with the work plan for all partners (Th)	1	31/12/2018



A3.2	Publications		DIBA in the virtual space shared by partners will publish periodically reports with the latest information on the project to summarize and share the lessons learned in each action. Reports every three months will be available. Some of them will be publically shared with the rest of wider group of stakeholders and the other urban authorities of Barcelona's province. There will be published on paper two reports of the project at the end with different target readers (one more technological, and the other for public in general)		End date 31/10/2021
	Deliverable number		Deliverable and partners involved		Delivery date
		Title	Reports with the latest information on the project to summarize and share the lessons learned	Target value	Delivery date
	D 3.2.1	Description	Reports with the latest information on the project to summarize and share the lessons learned in the main actions implemented	30	31/10/2021



A3.3	Digital activity	Social network accounts managed by the officer and a communication list will be made to be sure to reach the agreed social targets. There will be messages sorted by target groups: generalist, international, regional, local, and specialized media. The communication officer will manage and		Start date	End date
	communicate social networks interactions and response and will be responsible of the updated		content of the information. Creation of a virtual space shared between all PP with publishing tools,	01/11/2018	31/10/202
			Deliverable and partners involved	Target value	Delivery date
		Title	Approved list of target groups to reach the agreed social targets with digital activity	Target value	Delivery date
	D 3.3.1	Description	Approved list of target groups to reach the agreed social targets with digital activity	1	31/12/2018
		Title	Virtual community creation in virtual space in DIBA's web site	Target value	Delivery date
	D 3.3.2	Description	Virtual community creation in virtual space in DIBA's web site	1	31/12/2018
		Title	New social accounts for the project (Twitter, Linkedin, Youtube)	Target value	Delivery date
	D 3.3.3	Description	New social accounts for the project (Twitter, Linkedin, Youtube)	3	31/01/2019
		Title	Creation of the channels to manage digital activity	Target value	Delivery date
	D 3.3.4	Description	Creation of the channels to manage digital activity	4	31/01/2019



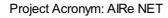
A3.4	Public events		Different public events will be held during the APAM for well-defined target groups to find opportunities to reduce the number of vehicles in the AIRe NET zones	Start date 01/01/2019	End date 30/11/2019
	Deliverable number		Deliverable and partners involved	Target value	Delivery date
		Title	Public events during the Air Pollution Abatement Marathon	Target value	Delivery date
	D 3.4.1	Description	Public events during the Air Pollution Abatement Marathon	30	30/11/2019



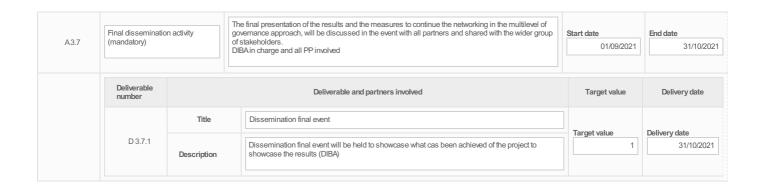
A3.5	Promotional mater	ial	There will be produced two different exhibitions with roll up stand systems to support the meetings and activitites the project will have.	Start date 01/02/2019	End date 31/10/2021
	Deliverable number		Deliverable and partners involved	Target value	Delivery date
		Title	Exhibition with roll up stand systems	Target value	Delivery date
	D 3.5.1	Description	Exhibition with roll up stand systems	2	31/10/2021



A3.6	Media relations		Aperson designed by DIBA will establish the style procedures, messages, images and instructions to give and send information to local and international media in the AIRe Net project. The communication officer will prepare periodically the contents of the messages to release to media by the partners. The		End date
	officer will prepare media kits and clear instructions to partners . There will be messages sorted by target groups: generalist, international, regional, local, and specialized DIBA in charge with a communication officer designed .				31/10/202
	Deliverable number		Deliverable and partners involved	Target value	Delivery date
		Title	Kit for the press	Target value	Delivery date
	D 3.6.1	Description	Kit for the press: articles, media files, interest resources, contact of the person responsible of the communication, etc.) and releases of content for media (target number?)	6	31/10/2021
		Title	Articles published	Target value	Delivery date
	D 3.6.2	Description	Articles published	30	31/10/2021
		Title	Style manual	Target value	Delivery date
	D 3.6.3	Description	Style manual: messages content, images, and instructions to PP		31/10/2021
		Title	List of communication targets by typologies and by media support]	Delianastete
	D 3.6.4	Description	List of communication targets by typologies and by media support (generalist, regional, specialized, digital, written)	Target value	Delivery date 31/10/2021



UIA





	Making pollution visible: Dissemination local and regional emissions and AQ information, forecast and health consequences		nination local and regional VV. Information products will be addressed to AR-e NE I partners, stakeholders and citizens. An		End date
A3.8			within 4 kilometre detail) after nourishiing it with the emissions measured and estimated in A4 (activity 4.3) This activity carried out by DIBA is aimed to make visible AQ to the zone. Specific targets will be municipal technicians, political and civil society in general, since it must allow a basic understanding of the problem and help to find the solutions	01/06/2019	31/10/202
	Deliverable number		Deliverable and partners involved	Target value	Delivery date
		Title	Maps and territorial views	Target value	Delivery date
	D 3.8.1	Description	Maps and territorial views		31/10/2021
		Title	Monitoring viewers	Target value	Delivery date
	D 3.8.2	Description	Monitoring viewers	4	31/10/2021
		Title	Technical reports	Target value	Delivery date
	D 3.8.3	Description	Technical reports	8	31/10/202



A3.9	Air Pollution Abatement Marathon (APAM)		The co-design of the local pollution abatement measures will be organized with an awareness campaign among citizens and users of different facilities (schools, sports, cultural, administrative) APAN the objective will center in raising awareness in the AIRe NET zone and organize workshops to boost participation and collect mobility data on the use of private vehicles. The training measurements will be done and indicators calculated to get a reference to check later when the pilot measures are implemented. The data will be used as well by BUSUP to propose collective ways of transport, carsharing and low carbon transport. Installation of emission registration devices and sensors. It will be coordinated by Th with each municipality.	Start date 01/02/2019	End date 28/02/2011
	Deliverable number		Deliverable and partners involved	Target value	Delivery date
		Title	Design of Communication, awareness and sensitization material for workshops	Target value	Delivery date
	D 3.9.1	Description	Design of Communication, awareness and sensitization material for workshops		28/02/2019
		Title	Design and planning of workshops and actions with different stakeholders .	Target value	Delivery date
	D 3.9.2	Description	Design and planning of workshops and actions with different stakeholders .		28/02/2019
		Title	Production of material for the workshops in the different facilities	Target value	Delivery date
	D 3.9.3	Description	Production of material for the workshops in the different facilities	5	28/02/2019



PP1 - Granollers city council - GR	Staff costs	Office and administration	Travel and accommodation	External expertise and services	Equipment	Sub-total	Revenues	Total
Description	Hours of staff dedicated to this WP.	N/A		Design of page for ARe NET with in the UA's web site				
Amount (€)	2,000	300.00	0	14,000	0	16,300.00	0	16,300.00
PP2 - Mollet del Vallès City Council - MOLL	Staff costs	Office and administration	Travel and accommodation	External expertise and services	Equipment	Sub-total	Revenues	Total
Description	Hours of staff dedicated to this WP.	N/A		Design of page for AIRe NET with in the UA's web site				
Amount (€)	1,638	245.70	0	14,000	0	15,883.70	0	15,883.70
PP3 - Montornes del Valles town council - MON	Staff costs	Office and administration	Travel and accommodation	External expertise and services	Equipment	Sub-total	Revenues	Total
Description	Hours of staff dedicated to this WP.	N/A		Design of page for AIRe NET with in the UA's web site				
Amount (€)	1,000	150.00	0	6,000	0	7,150.00	0	7,150.00
PP4 - Barcelona Provincial Council - DIBA	Staff costs	Office and administration	Travel and accommodation	External expertise and services	Equipment	Sub-total	Revenues	Total
Description	Hours of staff dedicated to this WP.	ΝΑ	Participation to 2 international scientific conferences	Services related to the organisation snf implementation of events (rollups,)or meetings and support on the communication plan tasks within the partnership	depreciation of computers for AIRe NET project			
Amount (€)	58,490	8,773.50	3,000	52,360	8,000	130,623.50	0	130,623.50
PP5 - THIGIS SERVEIS AMBIENTALS, S.L TH	Staff costs	Office and administration	Travel and accommodation	External expertise and services	Equipment	Sub-total	Revenues	Total
Description	Hours of staff dedicated to this WP.	N/A		Services related to the organisation snf implementation of events (rollups,)or meetings and support on the communication plan tasks within the partnership	depreciation of computers for AIRe NET project			
Amount (€)	16,805	2,520.75	0	51,000	12,000	82,325.75	0	82,325.75
PP6 - Barcelona Supercomputing Center - BSC	Staff costs	Office and administration	Travel and accommodation	External expertise and services	Equipment	Sub-total	Revenues	Total
Description	Hours of staff dedicated to this WP.	N/A						



PP7 - CSIC (Spanish National Research Council)	Staff costs	Office and administration	Travel and accommodation	External expertise and services	Equipment	Sub-total	Revenues	Total
Description	Hours of staff dedicated to this WP.	N/A	Participation to 2 international scientific conferences	Development of web based scientific communication with universities and other projects related 1000 eur x				
·				vear to update information and collect proposals and feedback				
Amount (€)	16,150	2,422.50	2,000	1,000	0	21,572.50	0	21,572.50
PP8 - Government of Catalonia	Staff costs	Office and administration	Travel and accommodation	External expertise and services	Equipment	Sub-total	Revenues	Total
Description	Hours of staff dedicated to this WP.	N/A						
Amount (€)	25,800	3,870.00	0	0	0	29,670.00	0	29,670.00
PP9 - BUSUP TECHNOLOGIES SL	Staff costs	Office and administration	Travel and accommodation	External expertise and services	Equipment	Sub-total	Revenues	Total
Description	Hours of staff dedicated to this WP.	N/A		Dissemination costs				
Amount (€)	1,000	150.00	0	32,000	0	33,150.00	0	33,150.00
PP10 - CTRL4 ENVIRO, S.L CTRL4	Staff costs	Office and administration	Travel and accommodation	External expertise and services	Equipment	Sub-total	Revenues	Total
Description	Hours of staff dedicated to this WP.	N/A		Dissemination costs				
Amount (€)	1,700	255.00	0	2,300	0	4,255.00	0	4,255.00
PP11 - UNIVERSITAT POLITECNICA DE CATALUNYA - InLUPC	Staff costs	Office and administration	Travel and accommodation	External expertise and services	Equipment	Sub-total	Revenues	Total
Description	Hours of staff dedicated to this WP.	N/A						
Amount (€)	3,727	559.05	0	0	0	4,286.05	0	4,286.05



	Indicative budget breakdown per year							
Year	2018	2019	2020	2021	Total			
Amount (%)	5 %	40 %	25 %	30 %	100.00 %			
Budget (€)	18,584.48	148,675.80	92,922.38	111,506.85	371,689.50			



Work Plan Per Work Packages - WorkPackage 4 (Implementation Work Package)

Title	The contribution of all emission sectors in the air citizens breathe: modelling and measuring
Start Date	01/11/2018
End Date	31/10/2021
Budget	967,108.85

Partners Involvement

PP 6 - Barcelona Supercomputing Center - BSC
PP1 - Granollers city council - GR PP2 - Mollet del Vallès City Council - MOLL PP3 - Montomes del Valles town council - MON PP4 - Barcelona Provincial Council - DIBA PP5 - THICIS SERVEIS AMBIENTALS, S.L TH PP6 - Barcelona Supercomputing Center - BSC PP7 - CSIC (Spanish National Research Council) PP8 - Government of Catalonia PP10 - CTRL4 ENVIRO, S.L CTRL4 PP11 - UNIVERSITAT POLITECNICA DE CATALUNYA - InLUPC
The combination of models is essential and encouraged by the European Air Quality Directive 2008/50/EC (AQD) as a tool for supporting air quality policy making. This WP will combine both approaches in order to: Assess the current air quality levels in the AIRe Net region. Quantify the sources' and regions to the air quality levels of the AIRe-Net region. The AIRe NET project will improve considerably the air quality levels of the AIRe-Net region. The AIRe NET project will improve considerably the air quality monitoring in the area of study, allowing obtaining regional background to urban to traffic gradients (Lenschow approach) for several pollutants including Black carbon and ozone. Morever, the full chemical composition of PM10 samples, at 5 sites (1 regional, 2 urban background and 2 traffic) will allow receptor modeling (Positive Matrix Factorization) for separating daily source contributions (from traffic exhaust, traffic on-exhaust, biomass combustion, industry, regional aerosol and diffuse dust emissions among others). In addition, an overwhileng deployment of passive diffusion tubes directly bylocal citizens will allow for a comprehensive spatial distribution of NO2, ozone and VOCs in the region, ensuring a good compromise between citizen involvement and quality data. An emission data warehouse will be implemented to store and share emission data between the local authorities. Measurements will be contrasted against modelled results to evaluate the system, which will be also used for the air quality planning works performed in WP5.

Activities, Deliverables and Outputs

Activity number	Activity title	Activity description and partners involved	Start date	End date
-----------------	----------------	--	------------	----------



A4.1	Air quality assess monitoring: source		Permanent air qualitymonitoring at 5 stations (2 traffic, 2 urban background and 1 regional background; in the AIRe NET zone) during 3 years and several short-term campaigns with high spatial resolution. Reference, scientific and low cost instrumentation for the monitoring of PMx, NOx, black carbon, SO2, czone and VOCs will be used favoring also the participation of citizens in science. Source apportionment before, during and after the implementation of strategies will be carried out by means of full chemical characterization of PMsamples and application of receptor modeling for	Start date 01/11/2018	End date 31/10/202
			source apportionment. Partner(s): CSIC (in charge) with contribution of Granollers, Mollet and Montornès and the other municipalities in the AIRe NET zone.		
	Deliverable number		Deliverable and partners involved	Target value	Delivery date
	D 4.1.1	Title	High quality air quality data in the AIRe NET zone	Target value	Delivery date
		Description	High quality air quality data in the AIRe NET zone (responsible partner: CSIC)	1	31/10/2021
		Title	Source apportionment study	Target value	Delivery date
	D 4.1.2	Description	Source apportionment study based on experimental chemical data and receptor modelling (PMF) (responsible partner: CSIC)	5	31/10/2021
		Title	Citizens training on the use of low-cost instruments	Target value	Delivery date
	D 4.1.3	Description	Citizens training on the use of low-cost instruments (responsible partner: CSIC)	500	31/10/2021
	Output Number		Project output	Target value	Delivery date
		Title	State-of-the-art characterization of air quality and source apportionment in the region]	
	O4.1.1	Description	State-of-the-art characterization of air quality and source apportionment in the region. High temporal and spatial resolution. (responsible partner: CSIC)	Target value	Delivery date 31/10/2021
		Title	Involvement of citizens in science and in urban challenges	Target value	Delivery date
	O4.1.2	Description	Involvement of citizens in science and in urban challenges (responsible partner: CSIC)	500	31/10/2021



	Traffic modelling		Development of a traffic simulation model of the selected area of study. This development consists in the construction of the network (including all the needed details to emulate the private and public transport), the demand analysis (using origin-destination matrices built from mobile data) and the calibration process (including speed data from floating car data). The model construction will not start from the scratch. It will reuses a current existent model of the First	Start date	End date
A4.2			Crown of the AMB from 2017 and will be expand with the new proposed study area. This calibrated traffic simulation model will allow to generate inputs for the emission data warehouse with respect to traffic issues. InLab FIB UPC (in charge) and all the municipalities	01/11/2018	31/08/2019
	Deliverable number		Deliverable and partners involved	Target value	Delivery date
		Title	Demand Data Analysis Report	Target value	Delivery date
	D 4.2.1	Description	Demand Data Analysis Report (responsible partner: inLab FIB)	1	31/08/2019
		Title	Traffic Simulation Data KPIs Report	Target value	Delivery date
	D 4.2.2	Description	Traffic Simulation Data KPIs Report (responsible partner: inLab FIB)	1	31/08/2019
	Output Number		Project output	Target value	Delivery date
		Title	Traffic simulation model		
	04.2.1	2.1 A calibrated traffic simulation model in VISI IM/http://ision-traffic.phproup.com/en-us/products/p	Acalibrated traffic simulation model in VISUM (http://vision-traffic.ptvgroup.com/en-us/products/ptv-	Target value	Delivery date
		Description Description Description Description			31/08/2019
		Title	Traffic Simulation Results	Target value	Delivery date
	04.2.2		Traffic Simulation Results for the current scenario (datafiles) (responsible partner: inLab FIB)	1	31/08/2019



A4.3	Emission data warehouse		Design and implementation of a web-based emission data warehouse system to manage, store and visualize emissions for the AIRe Net zone. The system will include existing emission inventories as well as emissions estimated during the project. The focus will be traffic, industry, agriculture, non-road mobile sources, residential combustion and biogenic sources. The modelled traffic data from A4.2 will be used for the estimation of street scale traffic emissions. The industrial emissions will be based on the new inventorythat will be shared and updated by municipalities (7.1), DIBA and DTES. The estimated emissions will be used for the air quality modelling tasks in A4.4. Partners: BSC (in charge), DTES, Granollers, Mollet.	Start date 01/11/2018	End date 31/10/201
	Deliverable number		Deliverable and partners involved	Target value	Delivery date
	D4.3.1	Title	Emission inventory report.]	
		Description	Emission inventory report for the AIRe Net zone (responsible partner: BSC). A comprehensive summary of air pollutant emissions from each emission sources and estimation methodologies applied.	Target value	Delivery date 31/10/2019
	Output Number		Project output	Target value	Delivery date
		Title	Web-based emission data warehouse]	
	04.3.1		Web-based emission data warehouse (responsible partner: BSC). An open access system to	Target value	Delivery date 31/10/2019
		Description	manage, store and visualize emissions for the ARe Net zone in a common format that will allow consistency and shared access.		31/10/2019



	regional (AF a source cor		Combination of the CALIOPE system () and the R-Line street scale model to simulate the current regional (AIRe Net zone, 1km2) and urban (Granollers and Mollet, 10m) air quality levels. Application of a source contribution modelling technique to quantify the contribution of traffic and industry from the ZQA1 to the AIRe Net and ZQ6 zones (and vice versa) in terms of NO2 and C3 concentrations. The	Start date	End date
A4.4	appointment		emission data compiled in A4.3 will be used as a basis together with already existing emissions estimated by CALIOPE for the rest of the study area. All the modelling results will be contrasted against the measurements performed in A4.1 in order to calibrate and validate the system. Partner(s): BSC (in charge), CSIC.	01/07/2019	30/04/2020
	Deliverable number		Deliverable and partners involved	Target value	Delivery date
	D 4.4.1	Title	Air quality modelling report		
				Target value	Delivery date
		Description	Air quality modelling report (responsible partner: BSC). A comprehensive summary of the air quality modelling results and the comparison with observed data and the limit values set out in the AQD.	1	30/04/2020
		Title	Source apportionment study based		
	D 4.4.2		Source apportionment study based on modelling techniques (responsible partner: BSC). A	Target value	Delivery date
		Description	comprehensive report of the sources' and regions' shares to ambient PM/0, PM2.5, NO2 and O3 in the AIRe Net zone and vicinity areas (ZQA6)and the comparison with observations.		30/04/2020
	Output Number		Project output	Target value	Delivery date
		Title	Modelled air quality maps for the AIRe Net zone		
	04.4.1	D	Modelled air quality maps for the AIRe Net zone (1km2, NO2, O3 and PM) and Mollet and Granollers urban areas (10m, NO2), in NetCDF / shapefile formats to be combined with other layers of	Target value	Delivery date 30/04/2020
		Description	information (responsible partner: BSC).		
		Title	Source apportionment database		
	0442			Target value	Delivery date
	04.4.2		Source apportionment database. Systematic collection of sources' and regions' shares to ambient	1	30/04/2020



	Health Impact ass		Studies will be carried out to establish a common qualityurban environment assessments with to historical data and characterization of air quality from A4.1, the health impacts of local air pollution will be evaluated. The mean weighted concentration of PM(10) or NO2 for the study population will estimated through the different concentration surface maps developed by AIRe NET. One study will measure the health and economic benefits of reducing air pollution in the would result in substantial.	Start date	End date
A4.5	in the AIRe NET z	one	Another study will focus in establishing procedures of cooperation to a better and systematic collection of health costs and AQ data in the AIRe NET to facilitate epidemiological research and urban quality management Partner(s): GR(in charge), MOLL	01/07/2019	30/04/2020
	Deliverable number		Deliverable and partners involved	Target value	Delivery date
		Title	Acomprehensive summary of the health effects air quality		D. B. Market
	D 4.5.1	Description	A comprehensive summary of the health effects air quality concentrations are estimate to have in the AIRe NET zone the last twenty years.	Target value	Delivery date 30/04/2020
		Title	Evaluation of registers	Target value	Delivery date
	D 4.5.2	D 4.5.2 Description	Description Evaluation of registers and indicators available on health in the AIRe NET.		30/04/2020
			An estimation of the health effects the reductions of air quality concentrations	Target value	Delivery date
	D 4.5.3	Description	An estimation of the health effects the reductions of air quality concentrations are estimate to have in the AIRe NET zone when local measures and supralocal measures are taken	1	30/04/2020
	Output Number		Project output	Target value	Delivery date
		Title	Estimate report on health and economic benefits	Target value	Delivery date
	O4.5.1 Descrip	04.5.1 Description Estimate report on health and economic benefits that would result from the pilot AIRe NET scenarios of improved air quality.		1	30/04/2020
		Title	Instructions and new mechanisms to collect data by health centers		
	04.5.2	Description	Instructions and new mechanisms to collect data by health centers to provide more foundation for epidemiological research with regard to the exposure of contaminants and the human response to this exposure	Target value	Delivery date 30/04/2020



PP1 - Granollers city council - GR	Staff costs	Office and administration	Travel and accommodation	External expertise and services	Equipment	Sub-total	Revenues	Total
Description	Hours of staff dedicated to this WP.	N/A		Estimate report on health and economic benefits that would result from the pilot AIRe NET scenarios of improved air quality.				
Amount (€)	6,000	900.00	0	35,000	0	41,900.00	0	41,900.00
PP2 - Mollet del Vallès City Council - MOLL	Staff costs	Office and administration	Travel and accommodation	External expertise and services	Equipment	Sub-total	Revenues	Total
Description	Hours of staff dedicated to this WP.	N/A		Estimate report on health and economic benefits that would result from the pilot AIRe NET scenarios of improved air quality.				
Amount (€)	6,000	900.00	0	12,000	0	18,900.00	0	18,900.00
PP3 - Montornes del Valles town council - MON	Staff costs	Office and administration	Travel and accommodation	External expertise and services	Equipment	Sub-total	Revenues	Total
Description	Hours of staff dedicated to this WP.	N/A						
Amount (€)	3,500	525.00	0	0	0	4,025.00	0	4,025.0
PP4 - Barcelona Provincial Council - DIBA	Staff costs	Office and administration	Travel and accommodation	External expertise and services	Equipment	Sub-total	Revenues	Total
Description	Hours of staff dedicated to this WP.	N/A						
Amount (€)	3,200	480.00	0	0	0	3,680.00	0	3,680.0
PP5 - THIGIS SERVEIS AMBIENTALS, S.L TH	Staff costs	Office and administration	Travel and accommodation	External expertise and services	Equipment	Sub-total	Revenues	Total
Description	Hours of staff dedicated to this WP.	N/A						
Amount (€)	4,700	705.00	0	0	0	5,405.00	0	5,405.0
PP6 - Barcelona Supercomputing Center - BSC	Staff costs	Office and administration	Travel and accommodation	External expertise and services	Equipment	Sub-total	Revenues	Total
Description	Hours of staff dedicated to this WP.	N/A						



Total (€)

672,859.00

100,928.85

1,000.00

159,500.00

32,821.00

967,108.85

0.00

967,108.85

PP7 - CSIC (Spanish National Research Council)	Staff costs	Office and administration	Travel and accommodation	External expertise and services	Equipment	Sub-total	Revenues	Total
	Hours of staff dedicated to this WP.	N/A	Participation to 1 international scientific conference	Development of web based scientific communication with universities	1 GRIMM for the concentrations of PM10, PM2.5 and PM1 in continuous			
Description				and other projects related 1000 eur x year to update information and collect proposals and feedback				
Amount (€)	161,877	24,281.55	1,000	2,500	32,821	222,479.55	0	222,479.55
PP8 - Government of Catalonia	Staff costs	Office and administration	Travel and accommodation	External expertise and services	Equipment	Sub-total	Revenues	Total
Description	Hours of staff dedicated to this WP.	N/A						
Amount (€)	36,675	5,501.25	0	0	0	42,176.25	0	42,176.25
PP10 - CTRL4 ENVIRO, S.L CTRL4	Staff costs	Office and administration	Travel and accommodation	External expertise and services	Equipment	Sub-total	Revenues	Total
Description	Hours of staff dedicated to this WP.	N/A						
Amount (€)	4,969	745.35	0	0	0	5,714.35	0	5,714.35
PP11 - UNVERSITAT POLITECNICA DE CATALUNYA - InLUPC	Staff costs	Office and administration	Travel and accommodation	External expertise and services	Equipment	Sub-total	Revenues	Total
Description	Hours of staff dedicated to this WP.	N/A		Demand Data (KINEO) 80.000,00 € Software Licenses (VISUM PTV) 30.000,00 €				
Amount (€)	256,350	38,452.50	0	110,000	0	404,802.50	0	404,802.5

UIA

		Indicative b	udget breakdown per ye	ar		
Year	2018	2019	2020		2021	Total
Amount (%)	0 %	40 %		40 %	20 %	100.00 %
Budget (€)	0.00	386,843.54	3	386,843.54	193,421.77	967,108.85
		Indicative bu	dget breakdown per acti	ivity		
Activity		Amount (%)			Budget (€)	
A4.1			15 %			145,066.33
A4.2			25 %			241,777.21
A4.3			25 %			241,777.2

A4.2	25 %	241,777.21
A4.3	25 %	241,777.21
A4.4	20 %	193,421.77
A4.5	15 %	145,066.33
Total	100.00 %	967,108.85



Title	Definition and efficacy assessments of the measures implemented: by regional authority, by Barcelona metropolitan area, by the networking of AIR-e NET
Start Date	01/11/2018
End Date	31/10/2021
Budget	1,012,258.65
Partners Involvement	
Responsible Partner	PP 7 - CSIC (Spanish National Research Council)
Involved Partners	PP1 - Granollers citycouncil - GR PP2 - Molter del Vallès City Council - MOLL PP3 - Montomes del Vallès town council - MON PP4 - Barcelona Provincial Council - DIBA PP5 - THIGIS SERVEIS AMBIENTALS, S.L TH PP6 - Barcelona Supercomputing Center - BSC PP7 - CSIC (Spanish National Research Council) PP8 - Government of Catalonia PP9 - BUSUP TECHNOLOGIES SL PP10 - CTRL4 ENVIRO, S.L CTRL4 PP11 - UNIVERSITAT POLITECNICA DE CATALUNYA- InLUPC
Summary	With the participatory design of measures in (A6) this (A5) implements the co-design measures at local and regional level, getting the support to take them with most of the investment the project uses for road signs, for save bike parking spaces close to public stations, for the IT systems develop to communicate with farmers, the improvement of walking and biking paths. Those investments not only will be used to the pilot implementation of the measures, but also will be new opportunities to reduce the use of cars and to communicate with drivers when ther could be a pollution episode. The main goal of A5 is to assess with the scientific partners the impact that those actions have in the quality of the air if we could scale them up. Furthermore, the assessment will be taking into account and quantified the effects of an external policy (for instance permanent low emission zone in the AVB) on the AIRe net zone. There fore, this work package will quantify what is the effect of the implementation of an action in a certain zone on the air quality levels of another region.
Activities, Deliverables	and Outputs

Work Plan Per Work Packages - WorkPackage 5 (Implementation Work Package)

Activity number Activity title Activity description and partners involved Start date End date



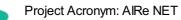
A5.1	Implementation of local (Granollers, Mollet, Montomès, DIBA): mobility, industry, agriculture and citizens		After the co-design with the Air Pollution Abatement Marathon and other participatory process the pilot measures to reduce local air emissions will be tried. Those will be measures such as restriction of speed in regional drive ways, intermodal areas (safe parking and better paths for bicycles, incentives for collective transport supply), incentives for better management freight/commodifies distribution centres, new intermodal and collective transport opportunities, restriction of vehicles in GR and MOLL in low emissions areas, economic incentives to use public transport and bike/carsharing, collective transport for local work, no permits for agricultural biomass burning. Partner(s): Granollers (in charge), Mollet, Montomès, DTES	Start date 01/03/2019	End date 30/11/2019
	Deliverable number		Deliverable and partners involved	Target value	Delivery date
		Title	Communication strategy		
	D 5.1.1	Description	Communication strategy and elaborations of instructions messages in public transport stations, mass media, schools, firms, other facilities, road signs Activity description and partners involved To develop a protocol for the communication of the measures established according to the development of the project state of affairs, results of simulations, social and environmental impacts of measures, communication of indicators To elaborate a protocol of communication system of alerts in cases of high atmospheric contamination. These protocols must be carried out in a coordinated way between the municipalities and will be led by the Barcelona Provincial Council.	Target value	Delivery date 31/08/2019
		Title	Incentives officially approved by each authority for the pilot abatement marathon measures	Target value	Delivery date
	D 5.1.2	Description	Incentives officially approved by each authority for the pilot abatement marathon measures	20	30/09/201
		Title Action communication protocol		Target value	Delivery date
	D 5.1.3	D 5.1.3 Description Title	Action communication protocol	1	30/09/201
			Title Atmosphere contamination alerts protocol.		Target value
	D 5.1.4	D 5.1.4 Description Atmosphere contamination alerts protocol.			30/09/201
		Title	Approved instructions to municipal services to water the streets	Target value	Delivery date
	D 5.1.5	Description	Approved instructions to municipal services to water the streets	17	31/08/201
		Title	Approved low emissions zones in Granollers and Mollet	Target value	Delivery date
	D 5.1.6	Description	Approved low emissions zones in Granollers and Mollet	2	30/09/201
	Output Number Title		Project output	Target value	Delivery date
			Means available to manage the implementation of local	Torrectualua	Dolinery data
	O 5.1.1	Description	Means available to manage the implementation of local (Granollers, Mollet, Montornès, DIBA) and regional strategies for the abatement pollution marathon.	9	Delivery date 30/09/201
		Title	Implementation of the air pollution abatement strategies	Target value	Delivery date
	O5.1.2	Description	Implementation of the air pollution abatement strategies	9	30/11/201



A5.2	Modelling assessment of abatement strategies		Modelling of the potential impact of a complete/permanent implementation of selected measures from A5.1, including vehicle restrictions in Granollers and Mollet (local measure), restriction of speed in regional drive ways and restriction of agricultural waste burning (regional measures). The impacts will be quantified at the street-level and regional level (inside and outside the AIRe net zone). The effect of an external policy (permanent low emission zone in the AMB) on the AIRe net zone will be also quantified. To emulate the measures related with traffic policies, the traffic simulation model developed in A4.2 will be used. The modelled results will be compared with the observations obtained in A5.3. Partner(s): BSC (in charge), Inlab	Start date 01/04/2020	End date 30/04/202
	Deliverable number		Deliverable and partners involved	Target value	Delivery date
		Title	Air Quality evaluation report]	
	D 5.2.1	Description	Air Quality evaluation report. Comprehensive assessment of the impact of permanent local, regional and external air quality policies on the AIRe Net zone's pollutant levels (responsible partner: BSC)	Target value	Delivery date 30/04/2021
	Output Number		Project output	Target value	Delivery date
		Title	Efficacy of implementation of external air quality policies on reducing NO2, O3 and PMIevels		
	O 5.2.1	Description	Quantification of the efficacy of complete/permanent implementation of local, regional and external air quality policies on reducing NO2, O3 and PMIevels in the AIRe Net zone (responsible partner: BSC)	Target value	Delivery date 30/04/202



A5.3	Monitoring the effects of strategies		Experimental evaluation of tested strategies at the permanent sites and additional locations of short- term campaigns (A4.1). Experimental efficiency will be used to validate modelling results (A5.2). Beside the effect of local and regional measures, also the effect of measures applied in the city of Barcelona will be evaluated and also the impact of Air-e Net measures on ozone formation at downwind area (Vic plane) where the highest European Ozone concentrations are registered.	Start date	End date		
10.0			Partner(s): CSIC (in charge) will lead the monitoring activity with contribution of personal staff from Granollers, Mollet, Montornès and the rest of the fourteen municipalities that would have equipment in their terrories.	01/04/2020	31/10/202		
	Deliverable number		Deliverable and partners involved	Target value	Delivery date		
		Title	Quantitative efficiency of Air-e Net measures				
				Target value	Delivery date		
	D 5.3.1	D 5.3.1 Description	D 5.3.1 Description Quantitative efficiency of Air-e Net measures in terms of NOx, PMx and other relevant parameters, including the targeted source contributions such as road traffic and agriculture (responsible partner: CSIC)			31/10/2021	
		Title	Quantitative effect of "Barcelona LEZ" on ZQA2VO region	Target value	Delivery date		
	D 5.3.2	Description	Quantitative effect of "Barcelona LEZ" on ZQA2VO region (responsible partner: CSIC)		31/10/2021		
		Title	Quantitative effect of Air-e Net measures in terms of ozone and precursors	Target value	Delivery date		
	D 5.3.3	Description	Quantitative effect of Air-e Net measures in terms of ozone and precursors in the Osona region (responsible partner: CSIC)	1 1	31/10/2021		
	Output Number		Project output	Target value	Delivery date		
	05.3.1 Des	Title State-of-the-art experimental evaluation of effectiveness of tested measures		Target value	Delivery date		
		Description	State-of-the-art experimental evaluation of effectiveness of tested measures (responsible partner: CSIC)	1	31/10/2021		



UIA

A5.4	Real time traffic and road monitoring through a network of smart sensors placed at strategic location in city streets, on roads and on highways		Generating information about the traffic flows in the area, from image analysis sensors of the company or from other conventional devices already existing including: - Main itineraries by tracking vehicles through their number plate recognised recognized in several monitored points of the network. - Traffic intensity. Done through simple counting from the computer vision sensors combined - Traffic characterisation characterization –type of vehicle Implemented also with vision and deep learning techniques. - Nean speed. - Journey times for segments of the network, according tracked vehicles. - Use of the dissuasive parking lots. - Noise pollution measured in dBA scale. CRTL4Enviro in charge, Granollers, Mollet, DIBA; DTES, BSC, In LAB	Start date 01/11/2018	End date 31/10/2021
	Deliverable number		Deliverable and partners involved	Target value	Delivery date
		Title	Images good enough to provide information.		
	D 5.4.1	Description	After camera and IA installation, each one of the 25 scenes will be customized till their images are ready to be analysed for the specified purpouses.	Target value 25	Delivery date 28/02/2019
		Title	Web showing availability of parking lot		
	D 5.4.2	Description	Final result of the deployment and commissioning of two cameras and one IAper parking lot. It is directly useful for citizens –they can choose the right parking to drive forehand- and for traffic managers. (Accuracy > 93%)	Target value 1	Delivery date 30/04/2019
		Title	First vehicle tracked and classified	Target value	Delivery date
	D 5.4.3	Description	As indicative of good enough image captures and providing first results on ride times and types of vehicles. (Accuracy > 90%)	1	31/10/2019
		Title	Noise level published]	
	D 5.4.4	Description	Signal from microphone integrated in each camera will be treated to convert the IAalso into a sonometer, to provide noise level in dBA Validation will be done with a calibrated sonometer in the same point than camera. (Accuracy > 85%)	Target value	Delivery date 31/10/2019
		Title	Conclusions document		
	D 5.4.5	Description	Gathering main facts of the company's participation and as user manual in order someone else can resume the provided service by themselves at the end of the project after paying the stipulated residual cost of equipment.	Target value	Delivery date 31/10/2021
	Output Number		Project output	Target value	Delivery date



	Estimation of polluthrough image	ition level	With the AQ pollution measures obtained in AIRe NET and images taken in different locations of the landscape, research will be done by means of deep learning techniques on the development of an innovative automatic image determination of good, medium or bad AQ. This part has been considered to check if cameras could represent low cost sensors that give basic AQ information for a area within the AIRe NET. The activity will consist in the creation of a new Neural Network (NI) specifically.	Start date	End date
A5.5	analysis.	01/11/2018	31/10/202		
	Deliverable number		Deliverable and partners involved	Target value	Delivery date
		Title	Neural network with specific functions and weights for pollution determination.]	
	D 5.5.1	D 5.5.1 Description	Neural network with specific functions and weights for pollution determination. A specific NN will be designed and programmed to better meet this unique case. Several approaches are expected to be assessed before finding the best model.	Target value	Delivery date 28/02/2019
		Title	Dataset of images from deployed cameras and measures from CSIC.]	
	D 5.5.2	Description	Description Dataset of images from deployed cameras and measures from CSIC. Result of labelling of at least 1.000 images with their corresponding pollution levels will be necessary to train, later, the NN. (1.000 images + pollution levels)		Delivery date 30/04/2015
		D 5.5.3 Description		Delianandete	
	D 5.5.3		Trained neural network		Target value
		Title	Neural network first test report]	
	D 5.5.4	Description	Neural network first test report Report about the validation results after four months operation Accuracy> 65%	Target value	Delivery date 29/02/2020
		Title	Pollution determination from image]	
	D 5.5.5 Description	Description	Pollution determination from image Acceptable accuracy for pollution determinations from images Accuracy> 85%	Target value	Delivery date 31/10/2021
	Output Number		Project output	Target value	Delivery date



PP1 - Granollers city council - GR	Staff costs	Office and administration	Travel and accommodation	External expertise and services	Equipment	Sub-total	Revenues	Total
Description	Hours of staff dedicated to this WP.	N/A		21,000 study to evaluate traffic from data collected in A5.4 15,000 surveys				
Amount (€)	28,340	4,251.00	0	36,000	0	68,591.00	0	68,591.00
PP2 - Mollet del Vallès City Council - MOLL	Staff costs	Office and administration	Travel and accommodation	External expertise and services	Equipment	Sub-total	Revenues	Total
Description	Hours of staff dedicated to this WP.	N/A		21,000 study to evaluate traffic from data collected in A5.4 15,000 surveys				
Amount (€)	27,350	4,102.50	0	36,000	0	67,452.50	0	67,452.5
PP3 - Montornes del Valles town council - MON	Staff costs	Office and administration	Travel and accommodation	External expertise and services	Equipment	Sub-total	Revenues	Total
Description	Hours of staff dedicated to this WP.	N/A		18,000 surveys				
Amount (€)	16,000	2,400.00	0	18,000	0	36,400.00	0	36,400.0
PP4 - Barcelona Provincial Council - DIBA	Staff costs	Office and administration	Travel and accommodation	External expertise and services	Equipment	Sub-total	Revenues	Total
Description	Hours of staff dedicated to this WP.	N/A		Study to evaluate traffic from data collected in A5.4				
Amount (€)	7,201	1,080.15	0	35,965	0	44,246.15	0	44,246.1
PP5 - THIGIS SERVEIS AMBIENTALS, S.L TH	Staff costs	Office and administration	Travel and accommodation	External expertise and services	Equipment	Sub-total	Revenues	Total
Description	Hours of staff dedicated to this WP.	N/A						
Amount (€)	13,200	1,980.00	0	0	0	15,180.00	0	15,180.0
PP6 - Barcelona Supercomputing Center - BSC	Staff costs	Office and administration	Travel and accommodation	External expertise and services	Equipment	Sub-total	Revenues	Total
Description	Hours of staff dedicated to this WP.	NA			3 workstations, 3 years of ArcGIS ® license for geoprocessing and visualizing data and 1 TomTom speed profiles ® license for estimating traffic emissions			



PP7 - CSIC (Spanish National Research Council)	Staff costs	Office and administration	Travel and accommodation	External expertise and services	Equipment	Sub-total	Revenues	Total
Description	Transport, installation and maintenance of instruments. Data validation and interpretation. Citizens training. Sampling. Chemical characterization of PMsamples. Receptor modelling	N/A	Travels for transport, installation and maintenance of instruments. Project meetings.	Auditing, Analysis of passive diffusion tubes	Depreciation of: - 3 aethalometers M4300 (Magee scientific) - 1 GRIMMEDM 180 D. Consumables.			
Amount (€)	139,497	20,924.55	1,000	2,500	32,821	196,742.55	0	196,742.55

PP8 - Government of Catalonia	Staff costs	Office and administration	Travel and accommodation	External expertise and services	Equipment	Sub-total	Revenues	Total
Description	Hours of staff dedicated to this WP.	N/A						
Amount (€)	15,850	2,377.50	0	0	0	18,227.50	0	18,227.50

PP9 - BUSUP TECHNOLOGIES SL	Staff costs	Office and administration	Travel and accommodation	External expertise and services	Equipment	Sub-total	Revenues	Total
Description	Hours of staff dedicated to this WP.	N/A						
Amount (€)	56,851	8,527.65	0	0	0	65,378.65	0	65,378.65

PP10 - CTRL4 ENVIRO, S.L CTRL4	Staff costs	Office and administration	Travel and accommodation	External expertise and services	Equipment	Sub-total	Revenues	Total
Description	Hours of staff dedicated to this WP.	N/A		The connection of occasional images of the cameras to the Catalan Traffic Service, as a service that centralizes this publication.	Depretation			
Amount (€)	114,617	17,192.55	0	30,000	58,926	220,735.55	0	220,735.55

PP11 - UNIVERSITAT POLITECNICA DE CATALUNYA - InLUPC	Staff costs	Office and administration	Travel and accommodation	External expertise and services	Equipment	Sub-total	Revenues	Total
Description	Hours of staff dedicated to this WP.	N/A						
Amount (€)	93,185	13,977.75	0	0	0	107,162.75	0	107,162.75
Total (€)	639,171.00	95,875.65	1,000.00	158,465.00	117,747.00	1,012,258.65	0.00	1,012,258.65

		Indicative bu	udget breakdown per year					
Year	2018	2019	2020 2021 T					
Amount (%)	0 %	30 %		40 %	30 %	100.00 %		
Budget (€)	0.00	303,677.60	404	4,903.46	303,677.60	1,012,258.65		
Indicative budget breakdown per activity								
Activity		Amount (%)			Budget (€)			
A5.1			15 %	4 151,				
A.5.2		15 %			15%			
A 5.3		25 %			25 %			

A 5.4	25 %	253,064.66
A5.5	20 %	202,451.73
Total	100.00 %	1,012,258.65



Work Plan Per Work Packages - WorkPackage 6 (Implementation Work Package)

Title	Participative co-design with wider group of stakeholders of pollution abatement actions (Granollers, Mollet, Montornès)
Start Date	01/11/2018
End Date	31/01/2021
Budget	312,386.85

Partners Involvement

Responsible Partner	PP 1 - Granollers city council - GR
Involved Partners	PP1 - Granollers citycouncil - GR PP2 - Mollet del Vallès City Council - MOLL PP3 - Montomes del Valles town council - MON PP4 - Barcelona Provincial Council - DIBA PP5 - THIGIS SERVEIS AMBIENTALS, S.L TH PP6 - Barcelona Supercomputing Center - BSC PP7 - CSIC (Spanish National Research Council) PP8 - Government of Catalonia PP9 - BUSUP TECHNOLOGIES SL PP10 - CTRL4 ENVIRO, S.L CTRL4 PP11 - UNIVERSITAT POLITECNICA DE CATALUNYA - InLUPC
Summary	The activities are all addressed to define the scope and co-design the pilot measures with the wider group of stakeholders, schools and other facilities, citizens and work force, freight transport and public transport. The speed and vehicle restrictions in several roads and low emissions zones will be establish in a participatory way. The worshops and other events will collect the information with users and will debate with a bottom up approach under the Air Pollution Abatement Marathon strategy A3.? Once the mitigation measures have been agreed municipalities will test it A5.1 and assess their impact in A 5.2 on one hend, modeling the pilot measures as if they were permanent and on the other, monitoring concentrations A5.3 The models will be tested as well, and traffic flows registers and analysis by cameras in city streets, roads and highways will assess the change in patterns the abatement measures have had A5.4. In this work package lessons will be learnt not only on the effectiveness of abatement measures, but also on awareness about the air we breathe in our cities and how could we change habits to improve it.

Activities, Deliverables and Outputs

Activity number	Activity title	Activity description and partners involved	Start date	End date
--------------------	----------------	--	------------	----------



A6.1	Measures to reduc from transport	Measures to reduce air emissions from transport Workshops about AQ and new collective and low carbon transport will be discussed. There will be held other with facilities users in the AIRe NET zone. Measures to reduce air emissions from transport Measures to reduce air emission zones in the cities and where the restriction of vehicles has to take place in GR and MOLL, with local technicians and AQ experts CSIC, PP Municipalities will debate and agree with Sagalés and AVB economic incentives to use public transport and bike/carpooling to move here Road and street signs will be placed to communicate on intermodality and parking opportunities BUP will propose collective transport and it will study mobility plans for connecting urban and public transport stations with industrial areas		Start date 01/12/2018	End date 31/10/20
	Deliverable number		Deliverable and partners involved	Target value	Delivery date
		Title	Worshops in schools	1	
	D 6.1.1	Description	Workshops about AQ and new collective and low carbon transport in schools will be discussed and data collected with the support of BUP's data analysis and the participatori activitites organized under the APAM by TH	Target value 10	Delivery date 30/09/2019
		Title	Conferences and meetings with sports, cultural and other types of facilities in AIRe NET	Target value	Delivery date
	D 6.1.2 Description Title D 6.1.3 Description	Description	Conferences and meetings with sports, cultural and other types of facilities in AIRe NET	10	30/09/201
		Citizens meetings to debate low emission zone limits	Target value	Delivery date	
		Description	Citizens meetings to debate low emission zone limits	2	30/06/201
		Title	Proposal agreement of economic incentives		
	D 6.1.4	Description	Final proposal agreement of economic incentives to use public transport and other collective transport in the area	Target value	Delivery date 30/06/201
		Title	Surveys on the limits	Target value	Delivery date
	D 6.1.5	Description	Surveys on the limits of the ZUAP GR and MOLL (meetings, mail, web, street)	2,000	30/06/201
		Title Agreement on incentives to be approved in the pilot test of measures A5.1		Target value	Delivery date
	D 6.1.6	Description	Agreement on incentives to be approved in the pilot test of measures A5.1	3	31/08/201
		Title	Municipal streets to be watered during the pilot Air pollution abatement marathon A5.1	Target value	Delivery date
	D 6.1.7	Description	Municipal streets to be watered during the pilot Air pollution abatement marathon A5.1	10	30/09/201
		Title	Number of collective transport settle to be used in A5.1	Target value	Delivery date
	D 6.1.8	Description	Number of collective transport settle to be used in A5.1	25	30/09/201
		Title	Road signs instal.lation]	D
	D 6.1.9	Description	Road signs instal.lation of LEAD screens to communicate APAM and information on intermodality and parking opportunities	Target value 25	Delivery date 31/08/201
	Output Number		Project output	Target value	Delivery date
		Title	Agreement on local pilot abatement	Target value	Delivery date
	O6.1.1	Description	Agreement on local pilot abatement measures to test GR, MOLL, MON	3	31/10/201





A6.2	After the URBACT project network FREIGHT TALS six key themes will be review with local stake holders to define and design integration centers : a-map and involvement of relevant stakeholders (governments, police, vehicle manufacturers, purchasing business, fleet operators, environmental health care professionals b-Data collection and Integration dentered environmental health care professionals b-Data collection and enforcement e-Voluntary behaviour change e-Voluntary behaviour change f-Procurement g-economic incentives : type vehicles and time table				End date 30/09/2019
	Deliverable number		Deliverable and partners involved	Target value	Delivery date
		Title	Map and involvement of relevant stakeholders		
	D 6.2.1	Description	Map and involvement of relevant stakeholders (governments, police, vehicle manufacturers, purchasing business, fleet operators, environmental health care professionals	Target value	Delivery date 31/03/2019
		Title	Meetings to discuss regulation and enforcement		D.F
	D 6.2.2	Description	Meetings to discuss regulation and enforcement and Voluntary behaviour change	Target value	Delivery date 30/06/2019
		Title	Report on data collected and feasibility onf integration centers	Target value	Delivery date
	D 6.2.3	Description	Report on data collected and feasibility onf integration centers	9	31/08/2019
	Output Number		Project output	Target value	Delivery date
		Title	Approved measures to be taken in A5.1 about urban freight transport to test pilot abatement	Target value	Delivery date
	O6.2.1	Description	Approved measures to be taken in A.5.1 about urban freight transport to test pilot abatement	3	30/09/2019



A6.3	Definition and des Passenger interm		Start date	End date	
A0.3			Surveys will be givinginformation on intermodality in the city and asking priority measures to improve it. The results will help to improve passenge to implement 3MOLL 3GR 4 DIBA	01/11/2018	31/01/202
	Deliverable number		Deliverable and partners involved	Target value	Delivery date
		Title	Public transportation stations]	Delinemedete
	D 6.3.1	Description	linformation in public transportation stations about the Air Pollution Abatement Marathon and safe paths to other cities by bicycle	Target value 10	Delivery date 30/09/2019
		Title	Parking for bicycles in 10 locations in the AIRe NET	Target value	Delivery date
	D 6.3.2 Description	Parking for bicycles in 10 locations in the AIRe NET	10	31/05/2019	
		Title	Target value	Delivery date	
	D 6.3.3		Description Surveys on user's needs for u rban mixed-mode commuting		5,000
		Title Report on new connexions to all public stations in the AIRe NET and priorities of investment		Target value	Delivery date
	D 6.3.4	Description	Report on new connexions to all public stations in the AIRe NET and priorities of investment	9	31/12/201
		Title Report on surveys results and analaysis of user priorities to implement D7.4.4 later on		Target value	Delivery date
	D 6.3.5	Description	Report on surveys results and analaysis of user priorities to implement D7.4.4 later on		29/02/2020
		Title	Report on the use of the new cages to disseminate importance of intermodality	Target value	Delivery date
	D 6.3.6 Report on the use of the new cages to disseminate the new cages to		Report on the use of the new cages to disseminate importance of intermodality		31/01/2021
	Output Number		Project output	Target value	Delivery date
		Title Information of APAMand promotion of passenger intermodality in the AIRe NET zone			Delivery date
	O 6.3.1	Description	Information of APAM and promotion of passenger intermodality in the AIRe NET zone	Target value 9	30/09/2019



A6.4	Definition and design of measures to reduce air pollutant emissions from agriculture		Development of New legislation based on a flexible permit taking into account the real-time ceilometer data of planetary boundary layer Study and proposal of new management methods for green waste Measures to be taken when atmospheric risk: develop instructions to give DTES in charge	Start date 01/01/2019	End date 31/12/2019	
	Deliverable number		Deliverable and partners involved	Target value	Delivery date	
		Title	Instal lation of ceilometers and register of data to measure the air pollution risk	Target value	Delivery date	
	D 6.4.1	Description	Instal.lation of ceilometers and register of data to measure the air pollution risk	1	31/08/2019	
		Title	Target value	Delivery date		
	D 6.4.2	Description	Report on new management methods for green waste	1	31/03/2019	
		Title	Title Instruccions and proposal of legislation to control the burning of vegetable waste		Delivery date	
	D 6.4.3	Description	Instruccions and proposal of legislation to control the burning of vegetable waste	1	30/04/2019	
		Title	Initial inventory of all farmers in the area	Target value	Delivery date	
	D 6.4.4	Description	Initial inventory of all farmers in the area	1	31/12/2019	
	Output Number		Project output		Delivery date	
	O 6.4.1 Description	Instructions and procedures to stop burning of vegetable agricultural	Target value	Delivery date		
		Description	Approved the instructions and procedures to stop burning of vegetable agricultural waste while pilot is going on	1 1	30/06/2019	



	Regional pilot strategies (DTES, DIBA) on speed reduction, where DTES and DIBA will decide. Approve road information, and procedures to organize the s			Start date	End date	
A6.5	vehicles restriction incentives to use p	oublic transport	Measuring the emissions of cars with remote sensing and testing pilot solutions Inform of gas stations for hybrid cars fueled with natural gas and electric charging stations Report on new low carbon vehicles and new technologies to reduce emissions in old cars	01/07/2019	31/10/201	
	Deliverable number		Deliverable and partners involved	Target value	Delivery date	
	D 6.5.1 Description	Approved instructions to water street cleaning supramunicipal roads	Target value	Delivery date		
		Description	Approved instructions to water street cleaning supramunicipal roads by DTES and DIBA	2	31/08/2019	
		Title	Title Approved instruction of speed reduction		Target value	Delivery date
	D 6.5.2	Description	Approved instruction of speed reduction for each administration with competence	4	30/09/2019	
		Title	Title Approved road information in road signs			
	D 6.5.3	Description	Approved road information in road signs to announce instructions and information about the with information about the Air Pollution Abatement Marathon	Target value 9	Delivery date 31/10/2019	
		Title	Report on new low carbon vehicles	Target value	Delivery date	
	D 6.5.4	Description	Report on new low carbon vehicles and new technologies to reduce emissions in old cars	20	31/08/2019	
	Output Number		Project output	Target value	Delivery date	
	O6.5.1	Title Agreement on measures		Target value	Delivery date	
		Description	Agreement on measures to be taken in A5.1 by supramunicipal authorities with competence in internunicipal roads	arget value	31/08/2019	



Work Package Budget

PP1 - Granollers city council - GR	Staff costs	Office and administration	Travel and accommodation	External expertise and services	Equipment	Sub-total	Revenues	Total
Description	Hours of staff dedicated to this WP.	N/A		surveys on the limits of the low emissions zone and intemodality GR D.6.1.5				
Amount (€)	52,000	7,800.00	0	15,100	0	74,900.00	0	74,900.0
PP2 - Mollet del Vallès City Council - MOLL	Staff costs	Office and administration	Travel and accommodation	External expertise and services	Equipment	Sub-total	Revenues	Total
Description	Hours of staff dedicated to this WP.	N/A		surveys on low emission zone and intermodality		[
Amount (€)	43,356	6,503.40	0	14,000	0	63,859.40	0	63,859.4
PP3 - Montornes del Valles town council - MON	Staff costs	Office and administration	Travel and accommodation	External expertise and services	Equipment	Sub-total	Revenues	Total
Description	Hours of staff dedicated to this WP.	N/A		Surveys on definition and design of passanger mobility				
Amount (€)	20,000	3,000.00	0	12,000	0	35,000.00	0	35,000.0
PP4 - Barcelona Provincial Council - DIBA	Staff costs	Office and administration	Travel and accommodation	External expertise and services	Equipment	Sub-total	Revenues	Total
Description	Hours of staff dedicated to this WP.	N/A				[
Amount (€)	3,524	528.60	0	0	0	4,052.60	0	4,052.6
PP5 - THIGIS SERVEIS AMBIENTALS, S.L TH	Staff costs	Office and administration	Travel and accommodation	External expertise and services	Equipment	Sub-total	Revenues	Total
Description	Hours of staff dedicated to this WP.	N/A						
Amount (€)	23,543	3,531.45	0	0	0	27,074.45	0	27,074.4
PP6 - Barcelona Supercomputing Center - BSC	Staff costs	Office and administration	Travel and accommodation	External expertise and services	Equipment	Sub-total	Revenues	Total
Description	Hours of staff dedicated to this WP.	N/A						



PP7 - CSIC (Spanish National Research Council)	Staff costs	Office and administration	Travel and accommodation	External expertise and services	Equipment	Sub-total	Revenues	Total
Description	Hours of staff dedicated to this WP.	N/A						
Amount (€)	7,050	1,057.50	0	0	0	8,107.50	0	8,107.50

PP8 - Government of Catalonia	Staff costs	Office and administration	Travel and accommodation	External expertise and services	Equipment	Sub-total	Revenues	Total
Description	Hours of staff dedicated to this WP.	N/A		study other steps of the plant remains in the municipalities of the VO				
Amount (€)	19,800	2,970.00	0	17,000	0	39,770.00	0	39,770.00

PP9 - BUSUP TECHNOLOGIES SL	Staff costs	Office and administration	Travel and accommodation	External expertise and services	Equipment	Sub-total	Revenues	Total
Description	Hours of staff dedicated to this WP.	N/A						
Amount (€)	48,252	7,237.80	0	0	0	55,489.80	0	55,489.80

PP10 - CTRL4 ENVIRO, S.L CTRL4	Staff costs	Office and administration	Travel and accommodation	External expertise and services	Equipment	Sub-total	Revenues	Total
Description	Hours of staff dedicated to this WP.	N/A						
Amount (€)	1,003	150.45	0	0	0	1,153.45	0	1,153.45

PP11 - UNIVERSITAT POLITECNICA DE CATALUNYA - InLUPC	Staff costs	Office and administration	Travel and accommodation	External expertise and services	Equipment	Sub-total	Revenues	Total
Description	Hours of staff dedicated to this WP.	N/A						
Amount (€)	1,491	223.65	0	0	0	1,714.65	0	1,714.65
Total (€)	221,119.00	33,167.85	0.00	58,100.00	0.00	312,386.85	0.00	312,386.85

Total

		Indicative b	udget breakdown per ye	ar			
Year	2018 2019 2020				2021 Total		
Amount (%)	0 %			40 %	30 %	100.00 %	
Budget (€)	0.00	93,716.06		124,954.74	93,716.06	312,386.85	
		Indicative but	dget breakdown per act	ivity			
Activity	Amount (%)			Budget (€)			
A6.1			15 %		46,858.03		
A6.2			20 %	62,477.37			
A6.3			20 %			62,477.37	
A 6.4	25 %		5%		78,096.71		
A6.5			20 %			62,477.37	

100.00 %

312,386.85



Work Plan Per Work Packages - WorkPackage 7 (Implementation Work Package)

Title	Development of networking decision support system for AQ management: new tools and methods to resolve data fragmentation
Start Date	01/11/2018
End Date	31/10/2021
Budget	379,405.05

Partners Involvement

Responsible Partner	PP 8 - Government of Catalonia
Involved Partners	PP1 - Granollers citycouncil - GR PP2 - Mollet del Vallès City Council - MOLL PP3 - Montornes del Valles town council - MON PP4 - Barcelona Provincial Council - DIBA PP5 - THIGS SERVEIS AMBIENTALS, S.L TH PP6 - Barcelona Supercomputing Center - BSC PP7 - CSIC (Spanish National Research Council) PP8 - Government of Catalonia PP9 - BUSUP TECHNOL.OGES SL PP10 - CTRL4 ENVIRO, S.L CTRL4 PP11 - UNIVERSITAT POLITECNICA DE CATALUNYA- InLUPC
Summary	The networking procedures developed will maintain information among partners and reduce marginal cost of updating. This will be the decision support system for AIRe NET zone that will add up local capacities. Once the contribution of sources has scientific evidence (A4.1) and the effective abatement strategies clear (A5.2) new cooperative procedures are approved to keep this cooperation in time. The new systems will reduce time, money and inefficiency and make possible to share local data and manage abatement measures, such as when there's a high pollution episode The information associated with the measurement of pollutants emitted by industrial activities is scattered, in different administrations that have competence in the environmental control of the activities. The evolution of GIA a computer application which is a web technology designed and created by DIBA will evolve to improve and share updated information in A4.3. The monitoring of stationary and mobile source emissions traditionally have been collected individually by regional government, local governments and private sectors, but the support system will collect data on stationary sources (industry, agriculture, or domestic emissions) and mobile sources (traffic flows). Thanks to the co-designed measures in A6.1 will be review and the check of opportunities will be explored. The aim is to reduce cars in the streets with a with multi-level governance approach and with the private sector too.

Activities, Deliverables and Outputs

Activity number Activity title Activity description and partners involved Start date End date



A7.1	Updated and coor inventory of indust		applications does not include air emissions among the variables collected, but its is updated frequently by each municipality. MOLL and MON use GIA but GR does not. The migration of GR's inventories to GIA will be done. DIBA will change the variables collected by GIA to include DTES information. DTES has information: -real-time and in-situ measurements in chimneys of 46 companies within the area of influence of AIRe NET. -periodic measurement in Electronic Register Books of Focus Emitters with more than 190 establishments located in the area of AIRe NET. The Connection of data will allow a permanently updated industrial emissions inventory	Start date 01/11/2018	End date 31/10/202
	Deliverable number		Deliverable and partners involved	Target value	Delivery date
		Title	Change of variables collected by GIA to include emission related data]	
	D7.1.1	Description	Change of variables collected by GIA to include emission related data: NOX, PM10, PM2.5, PM1, VOC, SO2, CO, PST, NH3, HCI, HF, benzè, CO2, CH4, N2O, SF6, Metalls pesants (As, Cd, Hg, Ni, Pb, Mn, Se, V, Zn, Cr, Cu), PCDD_F, PCB, HCB, PAHs Aromàtics Policiclics (BaP, BbF, BkF, Indpy, BghiPe, BaA, BahA, FluorA, BjF,), CO2, CH4, N2O i SF6	Target value	Delivery date 31/08/2019
		Title	Mgration of data	Target value	Delivery date
	D 7.1.2	Description	Mgration of data between DTES and GIA.	1	31/01/2020
		Title	New inventory developed in the current program	Target value	Delivery date
	D 7.1.3	Description	New inventory developed in the current program in GR		31/05/201
		Title	Connection of data	Target value	Delivery date
	D 7.1.4	Description	Connection of data between DIBA, DTES, GR, MOLL and MON :;	5	31/01/202
		Title	Open data to share with GIS with PP	Target value	Delivery date
	D 7.1.5	Description	Open data to share with GIS with PP	11	30/06/202
		Title	Mgration of data from GR to GIA	Target value	Delivery date
	D 7.1.6	Description	Mgration of data from GR to GIA		31/08/2019
		Title	Adjustments of connected data	Target value	Delivery date
	D 7.1.7	Description	Adjustments of connected data and development of front end viewer		31/10/202
	Output Number		Project output	Target value	Delivery date
		Title	Industrial emissions inventory platform	Target value	Delivery date
	07.1.1	Description	Industrial emissions inventory platform sharing data with DIBA,DTES,GR, MOLL, MON	5	31/08/202



A7.2	Updated and coordinated inventory of stationary sources of biomass burning form domestic and agriculture sectors DTES, GR, MOLL, MON		The development of a new GIS based system to register all agricultural permits to burn vegetable waste will make possible AIRe NET's authorities register the license and keep tract of the source points in case of bad AQ. DTES, with the Government of Catalonia's Agricultural Department, will develop a computer application which could be web technology designed to ask local authorities to tramit the register of permits. Nowadays the farmers in winter register the application in the local offices with no information about location, and the fire risk makes their control by DTES not enforced by law. There is no inventory of domestic biomass burning in the zone and the AIRe NET will conduct one on biomass and biogas burning in the AIRe NET zone.	Start date 01/03/2019	End date 31/01/202
	Deliverable number		Deliverable and partners involved	Target value	Delivery date
		Title	Computer application and to keep tract of the source points	Target value	Delivery date
	D 7.2.1	Description	Computer application and to keep tract of the source points		31/08/2019
		Title	Connection of data	Target value	Delivery date
	D 7.2.2	Description	Connection of data between DTES, GR, MOLL and MON	4	29/02/2020
	5700	Title	Report in domestic biogas burning	Target value	Delivery date
	D 7.2.3	Description	Report in domestic biogas burning		31/01/2020
		Title	Instructions to keep tract of the domestic emissions inventory	Target value	Delivery date
	D 7.2.4	Description	Instructions to keep tract of the domestic emissions inventory		30/06/2020
	Output Number		Project output	Target value	Delivery date
		Title	Agricultural emissions inventory platform	Target value	Delivery date
	07.2.1	Description	Agricultural emissions inventory platform sharing data with DTES,GR, MOLL, MON	4	31/01/2021
		Title Inventory of domestic biomass burning sources		Target value	Delivery date
	07.2.2	Description	Inventory of domestic biomass burning sources in AIRe NET zone	1	31/03/2020



A7.3	Coordinated registers of mobile sources, comprising any form of combustion-engine vehicle		 Selection of representative measurement points of urban and interurban roads in coordination with DIBA GR, MOLL, MON, CTRL4, In Lab and SCT- Reading of license plates, (A5.4), crossed with the data base of the General Directorate of Traffic to get information on type of vehicle, EURO classification and type of fuel. Determination of emissions associated to vehicles using non-intrusive methods: modeling and with remote measurement equipment (RSD) based on the absorption of polluting gases at a given wavelength Neasures to reduce air pollutant emissions from old vehicles The CO, NOx, PM, HC would be measured. Agreement on coordination procedures to update traffic flows data to share with DIBA DTES, GR, MOLL, MON, CTRL4, In LAB 	Start date 01/03/2020	End date 31/08/2021
	Deliverable number		Deliverable and partners involved	Target value	Delivery date
		Title	Selection of representative measurement points of urban and interurban roads	Target value	Delivery date
	D 7.3.1	Description	Selection of representative measurement points of urban and interurban roads	50	31/08/2020
		Title	Determination of emissions associated to vehicles	Target value	Delivery date
	D 7.3.2	Description	Determination of emissions associated to vehicles by different studies	4	30/06/2021
		Title	Report on coordination procedures	Target value	Delivery date
	D 7.3.3	Description	Report on coordination procedures between SCT, DIBA, GR, MOLL, MON		31/07/2021
	Output Number		Project output	Target value	Delivery date
		Title	Agreement on coordination procedures to keep updated traffic flows data	Target value	Delivery date
	07.3.1	Description	Agreement on coordination procedures to keep updated traffic flows data shared with DIBA DTES, GR, MOLL, MoN	5	31/08/2021



A7.4	Public- private collaborative cooperation as a strengthening partners to find collective transport solutions and better intermodal connexions		As a result of the analysis carried by BUP there will be developed new channels to collect mobility surveys on the urban authorities web sites. Mobility flows in industry, services and educational will be updated with the cooperation of the private sector. Opportunities and alternatives for collective transport will be explained and offer to users. Opportunities for school, industry, sport facilities. New measures will be proposed to improve intermodal connections and collective transport by private sector (Granollers/Mollet/Montomès, BUP)	Start date 01/01/2020	End date 31/10/202
	Deliverable number		Deliverable and partners involved	Target value	Delivery date
		Title	Report to match opportunities of collective transport]	Delivery date
	D 7.4.1	Description	Report on proposal of content in a new web application to match opportunities of collective transport	Target value	31/03/2020
		Title	Approval of the new application in each municipality to update collective transport opportunities	Target value	Delivery date
	D 7.4.2	Description	Development and approval of the new application in each municipality to update collective transport opportunities		31/12/2020
		Title	Meetings with private sector to propose business opportunities	Target value	Delivery date
	D 7.4.3	Description	Meetings with private sector to propose business opportunities	3	31/01/2021
		Title	Implementation the measures to be taken in their "hot " intermodal transport spots	Target value	Delivery date
	D 7.4.4	Description	Approval, by the responsible UA the implementation in less than two years the most priority measures to be taken in their "hot" intermodal transport spots	10	31/10/2021
	Output Number		Project output	Target value	Delivery date
		Title	New web to exchange information and opportunity to collective transport and car sharing	Target value	Delivery date
	07.4.1	Description	New web space in GR, MOLL, MON to exchange mobility information and find opportunities to collective transport and car sharing	1	30/06/202



	Local, regional, ar		In A6.5 the measures to take in the pilot APAMwere settled. Now, the aim is the approval of permanent of coordination measures with DIBA DTES. CR, MOLL, MON The approval of coordination to manage mitigation measures and common dissemination strategy when pollution episode occurs in the AIRe NET zone is the final goal to rech with this activity.	Start date	End date	
A7.5	abatement measu		Common approved measures to be taken when high pollution episode occurs Agreements on intermunicipal traffic speed limits Agreements on vehicles restrictions Agreements on domestic biomass burning control	01/12/2020	31/10/202	
	Deliverable number		Deliverable and partners involved	Target value	Delivery date	
		Title	Agreements on intermunicipal traffic speed limits	Target value	Delivery date	
	D 7.5.1	Description	Agreements on intermunicipal traffic speed limits DTES – DIBA-GR-MOLL-MON	6	30/06/2021	
		Title	Agreements on vehicles restrictions			
	D 7.5.2	D 7.5.2 Description	Agreements on vehicles restrictions With in the AIRe NET zone DTESW-DIBA	Target value	Delivery date 31/10/2021	
			Approval of instructions and procedures to stop burning of vegetable agricultural waste			
	D 7.5.3	Description	Approval of instructions and procedures to stop burning of vegetable agricultural waste in case of episode A7.5 DTES	Target value	Delivery date 31/01/2021	
		Title	Change in legislation to be able to fine cars under restriction to circulate when episode occurs	Target value	Delivery date	
	D 7.5.4	Description	Change in legislation to be able to fine cars under restriction to circulate when episode occurs	1	31/12/2020	
		Title	Officially approved measures to be taken in case of pollution episode	Target value	Delivery date	
	D 7.5.5	Description	Officially approved measures to be taken in case of pollution episode	1	28/02/2021	
	Output Number		Project output	Target value	Delivery date	
		Title	Local, regional, and national coordination tools and agreements to manage abatement measures	Target value	Delivery date	
	07.5.1	Description	Local, regional, and national coordination tools and agreements to manage abatement measures	20	30/09/2021	



Work Package Budget

PP1 - Granollers city council - GR	Staff costs	Office and administration	Travel and accommodation	External expertise and services	Equipment	Sub-total	Revenues	Total
Description	Hours of staff dedicated to this WP.	N/A		web design to search collective transport opportunites in the AIRe NET zone ans exachenge mobility information				
Amount (€)	26,054	3,908.10	0	15,200	0	45,162.10	0	45,162.1
PP2 - Mollet del Vallès City Council - MOLL	Staff costs	Office and administration	Travel and accommodation	External expertise and services	Equipment	Sub-total	Revenues	Total
Description	Hours of staff dedicated to this WP.	N/A						
Amount (€)	25,481	3,822.15	0	0	0	29,303.15	0	29,303.1
PP3 - Montornes del Valles town council - MON	Staff costs	Office and administration	Travel and accommodation	External expertise and services	Equipment	Sub-total	Revenues	Total
Description	Hours of staff dedicated to this WP.	N/A						
Amount (€)	11,887	1,783.05	0	0	0	13,670.05	0	13,670.0
PP4 - Barcelona Provincial Council - DIBA	Staff costs	Office and administration	Travel and accommodation	External expertise and services	Equipment	Sub-total	Revenues	Total
Description	Hours of staff dedicated to this WP.	N/A	Participation to 2 international conferences about consortium					
Amount (€)	45,680	6,852.00	2,000	0	0	54,532.00	0	54,532.0
PP5 - THIGIS SERVEIS AMBIENTALS, S.L TH	Staff costs	Office and administration	Travel and accommodation	External expertise and services	Equipment	Sub-total	Revenues	Total
Description	Hours of staff dedicated to this WP.	N/A						
Amount (€)	4,560	684.00	0	0	0	5,244.00	0	5,244.0
PP6 - Barcelona Supercomputing Center - BSC	Staff costs	Office and administration	Travel and accommodation	External expertise and services	Equipment	Sub-total	Revenues	Total
	Hours of staff	N/A						
Description	dedicated to this WP.							



PP7 - CSIC (Spanish National Research Council)	Staff costs	Office and administration	Travel and accommodation	External expertise and services	Equipment	Sub-total	Revenues	Total
Description	Hours of staff dedicated to this WP.	N/A						
Amount (€)	493	73.95	0	0	0	566.95	0	566.95

PP8 - Government of Catalonia	Staff costs	Office and administration	Travel and accommodation	External expertise and services	Equipment	Sub-total	Revenues	Total
Description	Hours of staff dedicated to this WP.	N/A		Traffic flow measures, report on remote sensing emissions and emissions associated with vehicles. Emission factor calibration				
Amount (€)	129,104	19,365.60	0	60,000	0	208,469.60	0	208,469.60

PP9 - BUSUP TECHNOLOGIES SL	Staff costs	Office and administration	Travel and accommodation	External expertise and services	Equipment	Sub-total	Revenues	Total
Description	Hours of staff dedicated to this WP.	N/A						
Amount (€)	7,454	1,118.10	0	0	0	8,572.10	0	8,572.10

PP10 - CTRL4 ENVIRO, S.L CTRL4	Staff costs	Office and administration	Travel and accommodation	External expertise and services	Equipment	Sub-total	Revenues	Total
Description	Hours of staff dedicated to this WP.	N/A						
Amount (€)	3,940	591.00	0	0	0	4,531.00	0	4,531.00

PP11 - UNIVERSITAT POLITECNICA DE CATALUNYA - InLUPC	Staff costs	Office and administration	Travel and accommodation	External expertise and services	Equipment	Sub-total	Revenues	Total
Description	Hours of staff dedicated to this WP.	N/A						
Amount (€)	7,454	1,118.10	0	0	0	8,572.10	0	8,572.10
Total (€)	262,787.00	39,418.05	2,000.00	75,200.00	0.00	379,405.05	0.00	379,405.05

A7.5

Total

Indicative budget breakdown per year												
Year	2018	2019	2020	2021		Total						
Amount (%)	0 %	б <u>30 %</u>		40 %	30 %	100.00 %						
Budget (€)	0.00	113,821.51	151,7	762.02 113,821.51		379,405.05						
Indicative budget breakdown per activity												
Activity		Amount (%)		Budget (€)								
A7.1			40 %	%								
A7.2			15 %	56,91								
A7.3			20 %	75,881								
A7.4			10 %			37,940.51						

15 %

100.00 %

56,910.76

379,405.05



Work Plan Per Work Packages - WorkPackage 8 (Investment Work Package)

Title	Investment
Start Date	01/11/2018
End Date	31/10/2021
Budget	1,287,531.55

Partners Involvement

Responsible Partner	PP 8 - Government of Catalonia
Involved Partners	PP1 - Granollers city council - GR PP2 - Mollet del Vallès City Council - MOLL PP3 - Montomes del Valles town council - MON PP4 - Barcelona Provincial Council - DIBA PP5 - THIGIS SERVEIS AMBIENTALS, S.L TH PP7 - CSIC (Spanish National Research Council) PP8 - Government of Catalonia
Summary	The main investment is the development of IT Systems to connect different levels of governance. The regional government (DTES) and DIBAneed the higher amount of investment to reach the desired output of industrial sources inventory and the output biomas stationary sources. GR, MOLL and MON will make some investment on their IT Systems as well. CSIC will invest in equipment to favor the participation of citizens in science A4.1 and scientifically monitor source appointment in before, during and after strategies are implemented. DTES will use a cellometer to register the planetary boundary layer and be able to determine when should be limited the biomass taking agriculture(A6.4). GR, MOLL and MON will develop a software and install LED screens D.6.1.9 to keep citizens informed about APAN, about measures taken when an episode occurs, the transport alternatives and the availability of internotal parking. For the APAMthere will be different equipment necessary for the implementation of the workshops and activities to boost participation in A6.1. There will be 10 kits of AIRe NET, 20 roll-up stands, a big floor game for the schools, and bio filters. These are enclosed structures capable of storing bikes. They will be close to intermodal hot spots: three in GR, three in MOLL, and four in other municipalities in AIRe NET zone once DIBA agrees with the mether terms and location of their installation.
Justification	The IT Systems to connect different levels of governance are the main objective of AIRe NET to add resources to share information, for instance, on emission inventories updated for the AIRe NET zone. The investment in equipment by CSIC, is to get more accurate characterization of AQ and source appointment and to favor the participation of citizens making air pollution visible. The DTES needs a ceilometer for the efficient coordination among local and regional policies and abatement measures. When the planetary boundary layer is low the fire permits will be denied until the conditions are beter. The investment will allow DTES to rule on it. LED screens D.6.1.9 to keep citizens informed are necessary to manage traffic and abatement measures throughout the cities. Messages (D.6.1.9) to keep citizens informed about APAM, about measures taken when an episode occurs, or the transport alternatives and the availability of intermodal parking. Th screens will disseminate as well information about AQ in the zone making it visible AQ. The "bicycle cages", close to public transport stations, will help to oc-design with social and economic sectors local abatement measures. They will show information on APAM intermodality connetions. Surveys will be done there and the results explained there as well, helping A6.3 with the aim to promote intermodal transport. The APAM.Will move people to co-design abatement measures, another main objective of AIRe NET.

Work Package Budget

PP1 - Granollers city council - GR	Staff costs	Office and administration	Travel and accommodation	External expertise and services	Equipment	Infrastructure and works	Sub-total	Revenues	Total
Description	Hours of staff dedicated to this WP.	N/A		LED screens	Platform IT Systems	Bicycle cages and LED screens			
I 8.1	2,000	300.00	0	0	0	30,000	32,300.00	0	32,300.00
18.2	5,000	750.00	0	15,000	0	110,000	130,750.00	0	130,750.00
18.3	5,000	750.00	0	0	48,665	0	54,415.00	0	54,415.00
Partner total (€)	12,000.00	1,800.00	0.00	15,000.00	48,665.00	140,000.00	217,465.00	0.00	217,465.00

PP2 - Mollet del Vallès City Council - MOLL	Staff costs	Office and administration	Travel and accommodation	External expertise and services	Equipment	Infrastructure and works	Sub-total	Revenues	Total
Description	Hours of staff dedicated to this WP.	N/A			Platform IT Systems	Bicycle cages and LED screens			
18.1	2,000	300.00	0	0	0	30,000	32,300.00	0	32,300.00
18.2	7,800	1,170.00	0	0	0	110,000	118,970.00	0	118,970.00
18.3	5,000	750.00	0	0	28,665	0	34,415.00	0	34,415.00
Partner total (€)	14,800.00	2,220.00	0.00	0.00	28,665.00	140,000.00	185,685.00	0.00	185,685.00



PP3 - Montornes del Valles town council - MON	Staff costs	Office and administration	Travel and accommodation	External expertise and services	Equipment	Infrastructure and works	Sub-total	Revenues	Total
Description	Hours of staff dedicated to this WP.	N/A			Platform IT Systems	LED screens			
18.2	3,000	450.00	0	0	0	59,000	62,450.00	0	62,450.00
18.3	7,200	1,080.00	0	0	18,666	0	26,946.00	0	26,946.00
Partner total (€)	10,200.00	1,530.00	0.00	0.00	18,666.00	59,000.00	89,396.00	0.00	89,396.00

PP4 - Barcelona Provincial Council - DIBA	Staff costs	Office and administration	Travel and accommodation	External expertise and services	Equipment	Infrastructure and works	Sub-total	Revenues	Total
Description	Hours of staff dedicated to this WP.	N/A			Development of GIA Systems to create sources industrial inventory	Bicycle cages			
I 8.1	2,000	300.00	0	0	0	40,000	42,300.00	0	42,300.00
18.3	8,152	1,222.80	0	0	122,150	0	131,524.80	0	131,524.80
Partner total (€)	10,152.00	1,522.80	0.00	0.00	122,150.00	40,000.00	173,824.80	0.00	173,824.80

PP5 - THIGIS SERVEIS AMBIENTALS, S.L TH	Staff costs	Office and administration	Travel and accommodation	External expertise and services	Equipment	Infrastructure and works	Sub-total	Revenues	Total
Description	Hours of staff dedicated to this WP.	N/A			Equipment for the Air Pollution Abatement Marathon				
18.4	4,550	682.50	0	0	35,000	0	40,232.50	0	40,232.50
Partner total (€)	4,550.00	682.50	0.00	0.00	35,000.00	0.00	40,232.50	0.00	40,232.50

PP7 - CSIC (Spanish National Research Council)	Staff costs	Office and administration	Travel and accommodation	External expertise and services	Equipment	Infrastructure and works	Sub-total	Revenues	Total
Description	Hours of staff dedicated to this WP.	N/A	Participation to international conference		4 sensores KUNAK				
18.5	10,866	1,629.90	1,000	0	0	0	13,495.90	0	13,495.90
18.6	0	0.00	0	0	40,000	0	40,000.00	0	40,000.00
Partner total (€)	10,866.00	1,629.90	1,000.00	0.00	40,000.00	0.00	53,495.90	0.00	53,495.90



PP8 - Government of Catalonia	Staff costs	Office and administration	Travel and accommodation	External expertise and services	Equipment	Infrastructure and works	Sub-total	Revenues	Total
Description	Hours of staff dedicated to this WP.	NA			Investment It Systems to reach the desired output of industrial sources inventory and the output biomas stationary sources	Ceilometer			
18.3	28,029	4,204.35	0	0	463,199	0	495,432.35	0	495,432.35
18.5	0	0.00	0	0	0	32,000	32,000.00	0	32,000.00
Partner total (€)	28,029.00	4,204.35	0.00	0.00	463,199.00	32,000.00	527,432.35	0.00	527,432.35
Total (€)	90,597.00	13,589.55	1,000.00	15,000.00	756,345.00	411,000.00	1,287,531.55	0.00	1,287,531.55



	Indicative budget breakdown per year						
Year	2018	2019	2020	2021	Total		
Amount (%)	0 %	25 %	35 %	40 %	100.00 %		
Budget (€)	0.00	321,882.89	450,636.04	515,012.62	1,287,531.55		



Investment 1	
Title	Investment 1. Bicycle cages to boost and survey intermodal transportation
Investment Description	Ten "bicycle cages" will be install.led close to public transport stations. Those are enclosed structures capable of storing bikes. They will be localted close to intermodal hot spots: three in GR, three in MCLL, and four in other municipalities in AIRe NET zone once DIBA agrees with them the terms and location of their installation. They will serve as well, carry out the surveys about passager intermodality A6.3 and disseminate information on A7.4 of the alternatives and connexions available to get to the public transport station. The goal will be to combine the advantages of standard racks, which allow many bicycles to be stored, and lockers, which provide security. Inside the enclosed cage, traditional and bi-level racks will be installed, along with a càmera. Entry to the bicycle cage will be controlled: riders must apply for a free bicycle smart card that allows access to the cage. Unlike bicycle lockers, racks in the cages are not reserved, meaning they are used on a first-come basis. While this may result at times with the racks being at-capacity, it does allow for many more people to use it. Abloycle locker sits empty and unused on days when the person renting the unit chooses not to bike, but a bike cage is available to anyone who has registered an access card.
Involved Partners	PP 1 - Granollers city council - GR PP 2 - Mollet del Vallès City Council - MOLL PP 4 - Barcelona Provincial Council - DIBA
Budget	106,900.00

Locations of investment

Number	Country		NUTS 2 level	NUTS 3 level		
1	SPAIN		Cataluña	Barcelona		
2	SPAIN		Cataluña	Barcelona		
be they are not interested in having the cage. The mit risk. The cages must be installed before the APAMst in DIBA is long and the agreements with the final UA			ansfer to four of the other UA part of the SMG. This could mean that ei ation action will be to install them in GR and MOLL as well, as the ot ts, and theywill be a reference point for many of the activities and inf here the cage has to be install take more time than the planned, the where the activities to be done could be develop as well. It will not b	hers. The other risk is between a procurement risk and a strategic ormation on intermodal connection. If the procurement procedure instal.lation will not be used for the APAM. To solve that, TH has		
Investment Documentation			em because a location is already proposed and the permits will be e wn once the location chosen is settled.	asily obtained. The other permits for DIBA's cages to be installed		
Ownership	bought by DIBA, there is still no location settled to be the project?GR, MOLL and the other UA in the SMG w		space (GR, MOLL) close to public transport stations own by RENFE and Sagalés, both public transport providers. The oth e installed on • Who owns the site where the investment is located? GR, MOLL, • Who will retain ownership of the investme where the rest of the cages will be placed • Who will take care of maintenance of the investment? Each UA where the cage allations and facilities owned by UA, with its staff or with a contract of maintenance.			

Activities, Deliverables

Activity number	Activity title	Activity description and partners involved	Start date	End date
--------------------	----------------	--	------------	----------



A8.1	Creation of reference "hot spots" for intermodal information		Promotion of intermodal transport "hot spots" in AIRe NET zone on which ten Bicycle parking cages will be installed for secure space to park Information about APAM and urban mixed-mode commuting i each one will be shown on the bike cages because each one will have different alternatives. They will serve as a reference point to answer surveys, announce information on abatement measures to take in each city. Surveys will be giving information on intermodality in the city and asking priority measures to improve it. The results will be analysed in a report that will help to improve intermodal transport connections.	Start date 01/06/2019	End date 30/09/2019
	Deliverable number		Deliverable and partners involved	Target value	Delivery date
	D 8.1.1 Description		Creation of reference spots to boost intermodal information and discuss priorities to improve it.	Target value	Delivery date
			Creation of reference spots to boost intermodal information and discuss priorities to improve it.	10	30/09/2019



Investment 2	
Title	Investment 2. LED screens to keep citizens informed
Investment Description	To communicate the pilot measures and different information in a coordinated way GR, MOLL and MON will develop a software and install LED screens D.6.1.9 to keep citizens informed about APAM, about measures taken when an episode occurs, the transport alternatives and the availability of intermodal parking. Th screens will disseminate as well information about AQ in the zone. The screens will disseminate as well, information about AQ in the zone making it visible. They will collaborate to resolve data fragmentation and easy the coordination of AQ management in the AIRe NET zone Management of AQ information, abatement measures, the traffic and parking status will be shown in the screens in real time - Customized management software: § 15.000 (CR) allows to control real-time screens and tatle systems and traffic, mobility/data and information abeen on the screens-It can be integrated with the expert system (system to create rules, alerts, etc) Each large format LED screen with complete installation and structure: 4800 € (VAT included) - Detector Quercus Technologies: € 1400 + VAT - Mscellaneous equipment for each screen (industrial pc + switchgear + transformer +) € 1000 + VAT - Installation of each screen and detector with electrical supply, concrete base, electrical installation: € 2000 + VAT - Wi-Fi or via plc link: € 600 + VAT This will mean 10 LED screens in GR 10 LED screens in MON 5 LED screens in MON
Involved Partners	PP 1 - Granollers city council - GR PP 2 - Mollet del Vallès City Council - MOLL PP 3 - Montornes del Valles town council - MON
Budget	312,170.00

Locations of investment

Number	Country		NUTS 2 level	NUTS 3 level				
1	SPAIN		Cataluña	Barcelona				
2	SPAIN		Cataluña	Barcelona				
3	SPAIN		Cataluña	Barcelona				
Investment Risk The investment plan could present risk because of the		The investment plan could present risk because of the	timming of public procurements that will have to follow the legal procedures established.					
Investment Documentation	Permissions are not required because it is planned to install the equipment on public roads and streets. The only requirement would be if the competence of the road is DIBA or DTES, a then a common agreement among partners could be settled							
Ownership	R,MOLL and MON own the public streets and they will retain ownership and maintain the investment .							
Activities, D	Activities, Deliverables							

Activity number	Activity title	Activity description and partners involved	Start date	End date
--------------------	----------------	--	------------	----------



A8.2	New road signs wi information on traff abatement measu	ic, AQ and	This activity is closely related to A5.1 because the screens will be one of the main information sources to citizens and drivers when abatement measures have to take place, either for the Air Pollution Abatement Marathon or for a high pollution episode	Start date 01/01/2019	End date 30/09/2019
	Deliverable number		Deliverable and partners involved	Target value	Delivery date
		Title	New road information system with LED screens	Target value	Delivery date
	D 8.2.1	Description	New road information system with LED screens in GR, MOLL and MON	10	30/09/2019



Investment	3							
Title		Investment 3. Development of IT Systems						
Investment Description		The evolution of GIA a computer application which is a web technology designed and created by DIBA will evolve to improve and update information in A4.3.and make the changes needed to share multi level governance information on industrial emissions A7.1. Furthermore the DTES IT Systems with information on industrial emissions will evolve to communicate with the new improved GIA platform A7.2 GR will build a inventory of activities with its own system and will adapt later the data to be migrated to the GIA platform. MOLL and MON are already using GIA and will have les investment to do. The three municipalities and DTES will work in their web pages the site to show information on transport A7.4.3 or the wharehouse emission inventory A4.3, AQ maps and the opendata about industries in their cities and agricultural activities. Making pollution visible will be carried by the WP3 activity to develop a web base dinterface for data retrieval. DTES will develop the new IT systems with a GIS about to reach the output of A7.2 (biomas stationary sources) and GR, MOLL and MON and the rest of SMG will incorporate information in their webs and the remain the new application. DTES will also ensure the front view web space to share A7.3 and DIBAwill work in the A3.3 virtual community.						
		PP 1 - Granollers city council - GR PP 2 - Mollet del Vallès City Council - MOLL PP 3 - Montornes del Valles town council - MON PP 4 - Barcelona Provincial Council - DIBA PP 8 - Government of Catalonia						
Budget		742,733.15						
Locations of	f investn	nent						
Number		Country	NUTS 2 level	NUTS 3 level				
1	SPAIN		Cataluña	Barcelona				
Investment Risk	¢	The fact that it does not exist nowadays the connection among different administration data on stationary and mobile sources, seems to indicate some technology risk in this investment. But the responsible of the IT system is in each investment described the administration that nowadays have more sophisticated applications and the new development builts in them the innovation. In addition, the PP who retains the ownership of the investment clud develop this pilot case in AIR e NET to the rest of the province (DIRA) or the regions (DTES) which lowers that is related with the new IT systems might present a strategic risk for the timely delivery objective, but all PP have agreed that it is reasonable the delivering established for the key project out puts.						
Investment Documentation		There is no permit needed except for the agreements to be made by DTES, DIBA, GR, MOLL, MON.						
Ownership		together with DTES. DIBA will own the improvements in investment in their systems to reach AIRe NET outputs	DIBAowns the virtual community network A3.3 will retain the ownership and will take care of maintenance of the investment and the dissemination of local and regional emissions (A3.6), together with DTES. DIBAwill own the improvements in GIA application and DTES the development in their system to share industrial data with PP. MDLL, GR, and M2N will own the investment in their systems to reach AIRe NET outputs DTES will retain owner ship of the new IT system A7.2 (biomas stationary sources) and the Mobilty data shared thanks to AIRe NET A7.3 A4.3 emission ware house will remain as DIBAowner ship who will transfer to the AIRe NET authorities the acces to keep its maintenance after the project ends					
Activities, D	olivorab	los						

Activity number Activity title Activity description and partners involved Start date End date



A8.3	IT systems developments to share information in a multilevel- governance approach Deliverable number		Evolution of GIA a computer application which is a web technology designed and created by DIBA will make possible to improve and update information to share multi level governance information on industrial emissions A7.1. DTES IT Systems with information on industrial emissions will evolve to communicate with the new improved GIA platform A7.2 GR will build a inventory of activities with its own system and will adapt later the data to be migrated to the GIA program. Making pollution visible will be carried by the WP3 activity to develop a web base interface for data retrieval. DTES will develop the new IT systems with a GIS about to reach. DTES will also ensure to share A7.3 and DIBA will work in the A3.3 virtual community.	Start date 01/01/2019	End date 31/05/2021
			Deliverable and partners involved		Delivery date
		Title	Individual systems to adapt and share information on industrial activities]	D.F
	D 8.3.1	Description	Changes and new developments in individual systems to adapt and share information on industrial activities	Target value 5	Delivery date 31/10/2020
		Title	Individual systems to adapt and share information on fire permits for biomass burning	Target value	Delivery date
	D 8.3.2	Description	Changes and new developments in individual systems to adapt and share information on fire permits for biomass burning	5	31/01/2020
		Title	Individual systems to adapt and share information on traffic flows, intermodality and parking space	Target value	Delivery date
	D 8.3.3	Description	Changes and new developments in individual systems to adapt and share information on traffic flows, intermodality and parking space	5	31/05/2021



Investment	4							
Title		Investment 4. Equipment for the	e Air Pollution Abateme	nt Marathon				
Investment Description		For the APAM there will be different equipment necessary for the implementation of the workshops and activities to boost participation in A6.1. There will be 10 kits of AIRe NET (in catalan means CLEAN AIR), 20 roll-up stands, a big floor game for the schools, and bio filters. During the months of April and September2019, information will be disseminated, among facilities, buildings and the Bike cages in the intermodal "hot spots". With the complicity of CSIC scientific community, citizens and different social groups A6.1, A6.2 will be addressed. The message will be: how we contribute on AQ and how can we reduce the number of vehicles in the streets. In October, biofilters will be installed inside the chosen buildings. The Air Pollution Abatement Marathon will have its most visual and concrete part from November to January 2020. During the campaign, there will be weekly measures that allow us to see if there are improvements in air quality. Each week the participants will be informed about the quality of the air they breathe and whether or not there are improvements in quality. These results will be exhibited visibly in the various participating building and the LED screens in the streets. During the Air Pollution Abatement Marathon, bicycle parking areas or other efficient means will be proposed and information will be given on public and pedestrian vehicle routes. Avideo clip of the Marathon pilot test and its environmental and social.						
Involved Partner	rs	PP 5 - THIGIS SERVEIS AVBIENTALS, S.L TH						
Budget		40,232.50						
Locations of	investm	ent						
Number		Country		NUTS 2 level		NUTS 3 level		
1	SPAIN			Cataluña	Barcelona	Barcelona		
Investment Risk	C.	The investment risk is a communication and engagement risk if the equipment is not effective enough to engage people and professionals with the Air Pollution Abatement Marathon. The long experience of TH with personnel that has been responsible of other Marathons on Energy efficiency will allow to change strategy and use the equipment with other activities than the initially planned.						
Investment Documentation		Permissions are not required because it is a mobile equipment.						
Ownership GR,MOLL and MON will receive form TH the equipment and offer it to the schools interested along with the rest of educational resources that y			nat yearly offers to centers.					
Activities, Deliverables								
Activity number		Activity title		Activity description and partners involved Start date End date			End date	



A8.4	AIRe NET kit (in catala CLEAN AIR kit)		An AIRe NET kit (in catala CLEAN AIR kit) with different measuring devices to measure: particles, nitrogen oxides, carbon oxides, humidity, temperature and other parameters according to the scientific community.	Start date 01/02/2019	End date 31/05/2019
	Deliverable number		Deliverable and partners involved	Target value	Delivery date
		Title	Production of AIRe NET kit to support activities to be done in schools and with young people	Target value	Delivery date
	D 8.4.1	Description	Production of AIRe NET kit to support activities to be done in schools and with young people	12	31/05/2019



A8.5	Bio filters to discuss relation between indoor and outdoor air quality				End date 28/02/2019
	Deliverable number		Deliverable and partners involved	Target value	Delivery date
	D 8.5.1 Description	Title	Bio filters to discuss relation between indoor and outdoor air quality	Target value	Delivery date
		Description	Bio filters to discuss relation between indoor and outdoor air quality	5	28/02/2019

A8.6	APAMgame		APAM, a great format game will be played in the main squares and schools of the SMG Taking advantatge that during the month of September the European Sustainable Mobility Week is celebrated, many actions will concentrate and many information about the next pilot measures (A.5.1) to approve will be announced.	Start date 01/01/2019	End date 28/02/2019
	Deliverable number		Deliverable and partners involved	Target value	Delivery date
	D 8.6.1	Title	Production of the APAMgame	Target value	Delivery date
		Description	Production of the APAMgame	3	28/02/2019



Investment 5										
Title		Investment 5. Ceilometer	ivestment 5. Ceilometer							
Investment Description		Ceilometer data are very useful to monitor the planetary boundary layer (PBL) which is the atmosphere depth where pollutants are dispersing, therefore offering a real time "dilution" factor of the emissions produced in the AIReNET area. This data will be used to allow/ban agricultural wastes in the AIReNET region, basing on the concept that under low PBL height, no permissions will be awarded (Activity D.6.4.1).								
Involved Partners		PP 7 - CSIC (Spanish National Research Council) PP 8 - Government of Catalonia								
Budget		45,495.90								
Locations of	f investm	ne nt								
Number		Country	NUTS 2 level	NUTS 3 level						
1	SPAIN		Cataluña	Barcelona						
Investment Risk		There are no specific risks associated to the ceilometer investment. The only drawback of the instrument is that it is not able to estimate PBL height when it is below 400 m, but this is not a problem for the project because any value below 400 m will automatically provoke a burning ban (too low dispersion of pollutants). The contingency plan in case of no data availability (very small risk) is not to allow ban on that specific day, until the malfunctioning of the ceilometer is resolved								
Investment Documentation There are no specific needs. The laser is totally eye-safe. The only requirement is to be installed in a relatively open space (10 m away from power supply and with no access from unauthorized persons.		(10 m away from high buildings) and preferably at ground level with								
Ownership			of GR. DTES will retain ownership of the investment at the end of th osts will be charge to DTES, while CSIC will give staff support in dat							

Activities, Deliverables

Activity number	Activity title	Activity description and partners involved	Start date	End date
-----------------	----------------	--	------------	----------



A8.7	Mangament of ceilometer data to allow/ban agricultural waste				End date 31/10/2021
	Deliverable number		Deliverable and partners involved	Target value	Delivery date
	D 8.7.1	Title	Report on the viability of innovative PBL	Target value	Delivery date
		Description	Report on the viability of innovative PBL height monitoring to allow/ban agricultural waste burning	1	31/10/2021



Investment 6	
Title	Investment 6. Equipment to monitor AQ and evaluate efficiency of measures (for A4.1 and A5.3)
Investment Description	CSIC will invest in equipment low cost sensors to favor the participation of citizens in science (A4.1) and scientifically monitor air quality before, during and after strategies are implemented (A5.3)
Involved Partners	PP 7 - CSIC (Spanish National Research Council)
Budget	40,000.00

Locations of investment

Number	Country		NUTS 2 level	NUTS 3 level			
1	SPAIN		Cataluña	Barcelona			
Investment Risk	Investment Risk The KUNAK low cost sensors represent an innovative way to monitor air quality in real time offering a quite good balance between data quality and cost, in order to improve spatial distribut of measurements. The risk is represented by possible loss of quality (precision and/or accuracy) within the project duration. The mitigation actions consist in a periodic calibration of each sensor with reference method. Contingency plan includes the use of additional passive diffusion tubes which offers same or higher quality of data although they lose time resolution.						
Investment Documentation							
Ownership	The site where low cost sensors are located belong to the municipality. The ownership of the sensors at the end of the project will be of CSIC but with a free rent to the municipality and MOLL during their lifetime (5 years). The maintenance will be charged to CSIC during the duration of the project and to the municipalities during their lifetime.						

Activities, Deliverables

Activity number	Activity title	Activity description and partners involved	Start date	End date
--------------------	----------------	--	------------	----------



A8.8	Deployment of low cost sensors to monitor air qualily		Air qualitymonitoring (CO, CO2, NOX, H2S, SO2, PM10, PM2.5 and PM1) by means of 4 low cost sensors, which will be deployed in several locations of the AIRe NET region, according to specific requirements such as: - creating pollution maps in AIReNET cities - help evaluating the efficiency of the air quality improvement measures, mostly for those measures expected to have an impact far away of the 5 permanent air quality stations. - specific measurement campaigns performed by local citizens Partner(s): CSIC (in charge) will lead the monitoring activity with contribution of personal staff from Granollers, Mollet and Montomès and the other municipalities in the AIRe NET zone	Start date 01/11/2018	End date 31/10/2021
	Deliverable number		Deliverable and partners involved	Target value	Delivery date
		Title	Report on the reliability of measurements performed	Target value	Delivery date
	D 8.8.1	Description	Report on the reliability of measurements performed by means of low cost sensors (calibration values, lifetime of performance) including instruction protocol for use by private citizens.	1	31/10/2021



Work Plan Per Work Packages - WorkPackage 9 (Closure and knowledge transfer work package)

Title	osure and knowledge transfer					
Start Date	01/11/2021					
End Date	31/10/2022					
Budget	15,000.00					

Responsible Partner	PP 1 - Granollers city council - GR
Involved Partners	PP1 - Granollers citycouncil - GR PP2 - Mollet del Vallès City Council - MOLL PP3 - Montornes del Valles town council - MON PP4 - Barcelona Provincial Council - DIBA PP5 - THIGIS SERVEIS AVBIENTALS, S.L TH PP6 - Barcelona Supercomputing Center - BSC PP7 - CSIC (Spanish National Research Council) PP8 - Government of Catalonia PP9 - BUSUP TECHNOLOGIES SL PP10 - CTRL4 ENVIRO, S.L CTRL4 PP11 - UNIVERSITAT POLITECNICA DE CATALUNYA - InLUPC
Summary	The administrative closure of the project will be a smooth task as it is related with a planned and organised project management where different progress reports are envisaged. They will accumulate the necessary information from all the partners to facilitate the closure procedure at the end of the project. The transfer of knowledge based on the project experience, it will be gathered lessons from all partners in order to capitalize their own experiences and provide useful and practical recommendations for future replications. It will be prepared a final report as a strategy assessment and recommendations which will include the lessons learned through the project conscring social, economic, technical issues (lead by UAbut with contributions from all other project participants). This final report should be useful of future projects. Moreover, fostering knowledge exchange will build and enhance the capacity of the different stakeholders involved at local but also at national and EU level.

Activities and Deliverables

Partners Involvement

Activity number	Activity title	Activity description and partners involved	Start date	End date
--------------------	----------------	--	------------	----------



A9.1	Transfer of knowledge activities Drafting and submission of the final qualitative report Participation to Urban Development Network (UDN) Project evaluation with UIA Experts Project evaluation with UIA Experts Project evaluation with UIA Experts Project evaluation with UIA Experts 			Start date 01/11/2021	End date 31/10/2022
	Deliverable number		Deliverable and partners involved	Target value	Delivery date
		Title	Final qualitative report	Target value	Delivery date
	D 9.1.1 Description	Final qualitative report	1	31/10/2022	



A9.2	Administrative clos	ure	Preparation and submission of final progress report	Start date 01/11/2021	End date 01/02/2022
	Deliverable number		Deliverable and partners involved	Target value	Delivery date
	Title		Final progress report	Target value	Delivery date
	D 9.2.1 Desc	Description	Final progress report	1	01/02/2022



Work Package Budget

Partner nam	e Staff cost (€)	Office and administration (€)	Travel and accommodation (€)	External expertise and services (€)	Equipment (€)	Infrastructure and construction works (€)	Sub-Total (€)	Revenues (€)	Total (€)
Granollers c council - GR	ty 0.00	0.00	0.00	15,000.00	0.00	0.00	0.00	0.00	15,000.00



Part E - Project Budget

Partner		ERDF co-fi	inancing		Contribution	Total		
Partner	Country	EUR	ERDF rate	Public	Private	Total	Budget	% of project budget
PP 1 - Granollers city council - GR	ES	434,094.48	80.00%	108,523.62	0.00	108,523.62	542,618.10	11.04%
PP 2 - Mollet del Vallès City Council - MOLL	ES	329,536.04	80.00%	82,384.01	0.00	82,384.01	411,920.05	8.38%
PP 3 - Montornes del Valles town council - MON	ES	159,140.80	80.00%	39,785.20	0.00	39,785.20	198,926.00	4.05%
PP 4 - Barcelona Provincial Council - DIBA	see ES	416,999.64	80.00%	104,249.91	0.00	104,249.91	521,249.55	10.60%
PP 5 - THIGIS SERVEIS AMBIENTALS, S.L TH	T ES	267,094.08	80.00%	0.00	66,773.52	66,773.52	333,867.60	6.79%
PP 6 - Barcelona Supercomputing Center - BSC	see ES	358,919.04	80.00%	89,729.76	0.00	89,729.76	448,648.80	9.13%
PP 7 - CSIC (Spanish National Research Council)	<mark>₹⊏</mark> ES	429,117.80	80.00%	107,279.45	0.00	107,279.45	536,397.25	10.91%
PP 8 - Government of Catalonia	s ES	744,778.04	80.00%	186,194.51	0.00	186,194.51	930,972.55	18.94%
PP 9 - BUSUP TECHNOLOGIES SL	s ES	140,741.52	80.00%	0.00	35,185.38	35,185.38	175,926.90	3.58%
PP 10 - CTRL4 ENVIRO, S.L CTRL4	s ES	203,283.04	80.00%	0.00	50,820.76	50,820.76	254,103.80	5.17%
PP 11 - UNIVERSITAT POLITECNICA DE CATALUNYA - InLUPC	3 ES	449,127.00	80.00%	112,281.75	0.00	112,281.75	561,408.75	11.42%
Total (€)		3,932,831.48	80.00%	830,428.21	152,779.66	983,207.87	4,916,039.35	100.00%

E.1 Project Budget Co-Financing Source (Fund) - Breakdown per Partner

E.2 Project Budget - Overview per Partner/ per Period



Partner	Preparation (Period 0)	Jan - Dec 2018	Jan - Dec 2019	Jan - Dec 2020	Jan - Dec 2021	Closure	Total
PP 1	20,000.00	2,980.00	151,562.18	185,398.99	167,676.93	15,000.00	542,618.10
PP 2	0.00	2,336.00	120,853.77	150,017.59	138,712.70	0.00	411,920.05
PP 3	0.00	1,021.75	57,654.00	72,699.61	67,550.65	0.00	198,926.00
PP 4	0.00	12,045.70	172,143.03	169,186.01	167,874.82	0.00	521,249.55
PP 5	0.00	12,036.58	122,762.32	103,345.96	95,722.74	0.00	333,867.60
PP 6	0.00	2,821.68	162,040.62	172,492.51	111,293.99	0.00	448,648.80
PP 7	0.00	2,750.24	185,992.82	205,305.00	142,349.20	0.00	536,397.25
PP 8	0.00	4,744.84	266,627.46	335,044.22	324,556.03	0.00	930,972.55
PP 9	0.00	2,324.32	57,426.71	64,064.63	52,111.25	0.00	175,926.90
PP 10	0.00	1,098.47	78,999.52	99,231.83	74,773.98	0.00	254,103.80
PP 11	0.00	1,957.84	212,818.55	220,433.52	126,198.84	0.00	561,408.75
Total (€)	20,000.00	46,117.42	1,588,880.95	1,777,219.85	1,468,821.13	15,000.00	4,916,039.35
%of total budget	0.41%	0.94%	32.32%	36.15%	29.88%	0.31%	100.00%

E.3 Project Budget - Overview per Partner/ per Work Package

Partner	Preparation (WP 1)	WP 2	WP 3	WP 4	WP 5	WP 6	WP 7	WP 8	Closure (WP 9)	Total
PP 1	20,000.00	43,300.00	16,300.00	41,900.00	68,591.00	74,900.00	45,162.10	217,465.00	15,000.00	542,618.10
PP 2	0.00	30,836.30	15,883.70	18,900.00	67,452.50	63,859.40	29,303.15	185,685.00	0.00	411,920.05
PP 3	0.00	13,284.95	7,150.00	4,025.00	36,400.00	35,000.00	13,670.05	89,396.00	0.00	198,926.00
PP 4	0.00	110,290.50	130,623.50	3,680.00	44,246.15	4,052.60	54,532.00	173,824.80	0.00	521,249.55
PP 5	0.00	158,405.90	82,325.75	5,405.00	15,180.00	27,074.45	5,244.00	40,232.50	0.00	333,867.60
PP 6	0.00	29,960.60	26,473.00	218,026.20	172,142.00	1,265.00	782.00	0.00	0.00	448,648.80
PP 7	0.00	33,432.30	21,572.50	222,479.55	196,742.55	8,107.50	566.95	53,495.90	0.00	536,397.25
PP 8	0.00	65,226.85	29,670.00	42,176.25	18,227.50	39,770.00	208,469.60	527,432.35	0.00	930,972.55
PP 9	0.00	13,336.35	33,150.00	0.00	65,378.65	55,489.80	8,572.10	0.00	0.00	175,926.90
PP 10	0.00	17,714.45	4,255.00	5,714.35	220,735.55	1,153.45	4,531.00	0.00	0.00	254,103.80
PP 11	0.00	34,870.70	4,286.05	404,802.50	107,162.75	1,714.65	8,572.10	0.00	0.00	561,408.75
Total (€)	20,000.00	550,658.90	371,689.50	967,108.85	1,012,258.65	312,386.85	379,405.05	1,287,531.55	15,000.00	4,916,039.35
%of total budget	0.41%	11.20%	7.56%	19.67%	20.59%	6.35%	7.72%	26.19%	0.31%	100.00%

E.4 Project Budget - Overview per Work Package/ per Period



Work Package	Preparation	Jan - Dec 2018	Jan - Dec 2019	Jan - Dec 2020	Jan - Dec 2021	Closure	Total
WP 1	20,000.00						20,000.00
WP 2		27,532.95	220,263.56	165,197.67	137,664.73		550,658.90
WP 3		18,584.48	148,675.80	92,922.38	111,506.85		371,689.50
WP4		0.00	386,843.54	386,843.54	193,421.77		967,108.85
WP 5		0.00	303,677.60	404,903.46	303,677.60		1,012,258.65
WP 6		0.00	93,716.06	124,954.74	93,716.06		312,386.85
WP7		0.00	113,821.52	151,762.02	113,821.52		379,405.05
WP 8		0.00	321,882.89	450,636.04	515,012.62		1,287,531.55
WP 9						15,000.00	15,000.00
Total (€)	20,000.00	46,117.42	1,588,880.95	1,777,219.85	1,468,821.13	15,000.00	4,916,039.35
%of total budget	0.41%	0.94%	32.32%	36.15%	29.88%	0.31%	100.00%

E.5 Project Budget - Overview per Partner/ per Budget Line

Partner	Staff	Office and administration	Travel and accommodation	External expertise and services	Equipment	Infrastructure and construction works	Sub-total	Revenues	Total
PP 1	158,394.00	23,759.10	6,500.00	165,300.00	48,665.00	140,000.00	542,618.10	0.00	542,618.10
PP 2	139,787.00	20,968.05	6,500.00	76,000.00	28,665.00	140,000.00	411,920.05	0.00	411,920.05
PP 3	72,400.00	10,860.00	2,000.00	36,000.00	18,666.00	59,000.00	198,926.00	0.00	198,926.00
PP 4	202,517.00	30,377.55	6,030.00	112,175.00	130,150.00	40,000.00	521,249.55	0.00	521,249.55
PP 5	201,624.00	30,243.60	4,000.00	51,000.00	47,000.00	0.00	333,867.60	0.00	333,867.60
PP 6	364,912.00	54,736.80	3,000.00	0.00	26,000.00	0.00	448,648.80	0.00	448,648.80
PP 7	362,115.00	54,317.25	5,300.00	9,023.00	105,642.00	0.00	536,397.25	0.00	536,397.25
PP 8	309,977.00	46,496.55	2,300.00	77,000.00	463,199.00	32,000.00	930,972.55	0.00	930,972.55
PP 9	123,306.00	18,495.90	2,125.00	32,000.00	0.00	0.00	175,926.90	0.00	175,926.90
PP 10	139,372.00	20,905.80	2,600.00	32,300.00	58,926.00	0.00	254,103.80	0.00	254,103.80
PP 11	389,405.00	58,410.75	3,593.00	110,000.00	0.00	0.00	561,408.75	0.00	561,408.75
Total (€)	2,463,809.00	369,571.35	43,948.00	700,798.00	926,913.00	411,000.00	4,916,039.35	0.00	4,916,039.35
%of total budget	50.12%	7.52%	0.89%	14.26%	18.85%	8.36%	100.00%	0.00%	100.00%

E.6 Project Budget - Overview per Work Package/ per Budget Line



Work Package	Staff Costs (€)	Office and administration (€)	Travel and accommodation (€)	External expertise and services (€)	Equipment (€)	Infrastructure and Works (€)	Sub-total (€)	Revenues (€)	Total (€)
WP 1	0.00	0.00	0.00	20,000.00	0.00	0.00	0.00	0.00	20,000.00
WP 2	425,946.00	63,891.90	33,948.00	26,873.00	0.00	0.00	550,658.90	0.00	550,658.90
WP 3	151,330.00	22,699.50	5,000.00	172,660.00	20,000.00	0.00	371,689.50	0.00	371,689.50
WP 4	672,859.00	100,928.85	1,000.00	159,500.00	32,821.00	0.00	967,108.85	0.00	967,108.85
WP 5	639,171.00	95,875.65	1,000.00	158,465.00	117,747.00	0.00	1,012,258.65	0.00	1,012,258.65
WP 6	221,119.00	33,167.85	0.00	58,100.00	0.00	0.00	312,386.85	0.00	312,386.85
WP 7	262,787.00	39,418.05	2,000.00	75,200.00	0.00	0.00	379,405.05	0.00	379,405.05
WP 8	90,597.00	13,589.55	1,000.00	15,000.00	756,345.00	411,000.00	1,287,531.55	0.00	1,287,531.55
WP 9	0.00	0.00	0.00	15,000.00	0.00	0.00	0.00	0.00	15,000.00
Total (€)	2,463,809.00	369,571.35	43,948.00	700,798.00	926,913.00	411,000.00	4,916,039.35	0.00	4,916,039.35
%of total budget	50.12%	7.52%	0.89%	14.26%	18.85%	8.36%	100.00%	0.00%	100.00%



Total (€)

Part F - Partners contribution

Source(s) of Contribution									
Total Contribution	083,207.87 Tot	al Contribution Target	983,207	.87					
PP1 - Granollers city council - GR									
Name of Organisation/ Source of Contribution	Legal Status	% of Total Partner Contribution	Amount (€)	Cash or In-kind Contribution	Comment				
Granollers citycouncil	Public	100.00 %	108,523.62	cash	Cofinancing by urban authority				

108,523.62

100.00

PP2 - Mollet del Vallès City Council - MOLL

Name of Organisation/ Source of Contribution	Legal Status	% of Total Partner Contribution	Amount (€)	Cash or In-kind Contribution	Comment
Mollet del Vallès City Council	Public	100.00 %	82,384.01	cash	Cofinancing by urban authority
Total (€)		100.00	82,384.01		Contribution Target 82,384.01

PP3 - Montornes del Valles town council - MON

Name of Organisation/ Source of Contribution	Legal Status	% of Total Partner Contribution	Amount (€)	Cash or In-kind Contribution	Comment
Montornes del Valles town council	Public	100.00 %	39,785.20	cash	Cofinancing by urban authority
Total (€)		100.00	39,785.20		Contribution Target 39,785.20

PP4 - Barcelona Provincial Council - DIBA

Name of Organisation/ Source of Contribution	Legal Status	%of Total Partner Contribution	Amount (€)	Cash or In-kind Contribution	Comment
Barcelona Provincial Council	Public	100.00 %	104,249.91	cash	Cofinancing by partner with staff and administration costs dedicated to the project
Total (€)		100.00	104,249.91		Contribution Target 104,249.91

PP5 - THIGIS SERVEIS AMBIENTALS, S.L. - TH

Name of Organisation/ Source of Contribution	Legal Status	% of Total Partner Contribution	Amount (€)	Cash or In-kind Contribution	Comment
THIGIS SERVEIS AMBIENTALS, S.L.	Private	100.00 %	66,773.52	cash	Cofinancing by partner with staff and administration costs dedicated to the project
Total (€)		100.00	66,773.52		Contribution Target 66,773.52

PP6 - Barcelona Supercomputing Center - BSC

108,523.62

Contribution Target



Name of Organisation/ Source of Contribution	Legal Status	%of Total Partner Contribution	Amount (€)	Cash or In-kind Contribution	Comment
Barcelona Supercomputing Center	Public	100.00 %	89,729.76	cash	Cofinancing by partner with staff and administration costs dedicated to the project
Total (€)		100.00	89,729.76		Contribution Target 89,729.76

PP7 - CSIC (Spanish National Research Council)

Name of Organisation/ Source of Contribution	Legal Status	% of Total Partner Contribution	Amount (€)	Cash or In-kind Contribution	Comment
CSIC (Spanish National Research Council)	Public	100.00 %	107,279.45	cash	Cofinancing by partner with staff and administration costs dedicated to the project
Total (€)		100.00	107,279.45		Contribution Target 107,279.45

PP8 - Government of Catalonia

Name of Organisation/ Source of Contribution	Legal Status	% of Total Partner Contribution	Amount (€)	Cash or In-kind Contribution	Comment
Government of Catalonia	Public	100.00 %	186,194.51	cash	Cofinancing by partner with staff and administration costs dedicated to the project
Total (€)		100.00	186,194.51		Contribution Target 186,194.51

PP9 - BUSUP TECHNOLOGIES SL

Name of Organisation/ Source of Contribution	Legal Status	% of Total Partner Contribution	Amount (€)	Cash or In-kind Contribution	Comment
BUSUP TECHNOLOGIES SL	Private	100.00 %	35,185.38	cash	Cofinancing by partner with staff and administration costs dedicated to the project
Total (€)		100.00	35,185.38		Contribution Target 35,185.38

PP10 - CTRL4 ENVIRO, S.L. - CTRL4

Name of Organisation/ Source of Contribution	Legal Status	%of Total Partner Contribution	Amount (€)	Cash or In-kind Contribution	Comment
CTRL4 ENMRO, S.L.	Private	100.00 %	50,820.76	cash	Cofinancing by partner with staff and administration costs dedicated to the project
Total (€)		100.00	50,820.76		Contribution Target 50,820.76

PP11 - UNIVERSITAT POLITECNICA DE CATALUNYA - InLUPC

Name of Organisation/ Source of Contribution	Legal Status	%of Total Partner Contribution	Amount (€)	Cash or In-kind Contribution	Comment
UNIVERSITAT POLITECNICA DE CATALUNYA	Public	100.00 %	112,281.75	cash	Cofinancing by partner with staff and administration costs dedicated to the project
Total (€)		100.00	112,281.75		Contribution Target 112,281.75

Part G - Risk Management

UIA

Description of the risk		Properties		Actions to mitigate the risk	
	The KUNAK low cost sensors represent an innovative way to monitor air quality in real time offering a quite good balance between data quality and cost, in order to improve spatial distribution of measurements	Impact Likelihood	Mnor Possible	he risk is represented by possible loss of quality (precision and/or accuracy) within the project duration. The mitigation actions consist in a periodic calibration of each sensor with reference method. Contingency plan includes the use of additional passive diffusion tubes which offers same or higher quality of data although they lose time resolution.	



Part H - Confirmation

(Main) Urban Authority Granollers city council - GR

By signing the application form the (Main) Urban Authority hereby confirms that:

- the Urban Authorities involved in this project proposal are not involved in other proposals submitted to the UIA Initiative as part of this current Call for Proposals;
- the project neither in whole nor in part has or will receive any other complementary EU funding (except for the funding indicated in this application form) during the whole duration of the project;
- the project partners listed in the application form are committed to take part in the project's activities and financing;
- the (Main) Urban Authority and the project partners will act according to the provisions of the relevant national and EU legislation and policies (especially regarding structural funds, public procurement, state aid, environment and equal opportunities) as well as the specific provisions of the UIA Initiative;
- the information in the Application Form is accurate and true to the best knowledge of the (Main) Urban Authority
- general information about this project can be used by the UIA Initiative to liaise with national and regional authorities in charge of implementation of operational programmes funded by the European Structural and Investment Funds

Forename, Surname	Mayoral Antigas, Josep	Date	30/03/2018
Position	Mayor	Place	Granollers
Authorized signature of (Main) Urban Authority			